February 2020





Town Centres, Local Centres & Shopping Parades -Details of Occupancy Background Paper



Preface

Title of Document

Town Centres, Local Centres & Shopping Parades - Details Of Occupancy - February 2020

Updates

20 February 2020

Summary of Occupancy - table & conclusions amended

Contents

Introduction	2
Assumptions, Definitions and Notes	2
Use Classes	
List of Shopping Areas	5
Map of Shopping Areas	6
Summary of Occupancy	7
Bishopstoke - Riverside	8
Bishopstoke - Whalesmead	10
Botley - Village Centre	12
Bursledon - Lowford/Portsmouth Road	14
Bursledon - Pilands Centre	16
Chandler's Ford - Ashdown Road	
Chandler's Ford - Bournemouth Road	20
Chandler's Ford - Central Precinct	22
Chandler's Ford - Falkland Road	26
Chandler's Ford - Fryern Arcade/The Mall/Winchester Road - Primary Shopping Frontage	28
Chandler's Ford - Fryern Arcade/The Mall/Winchester Road - Secondary Shopping Frontage	
Chandler's Ford - Hiltingbury Road (Eastern End)	
Chandler's Ford - Hiltingbury Road (Western End)	
Chandler's Ford - Hursley Road	
Eastleigh - Boyatt Shopping Centre / Shakespeare Road	40
Eastleigh - Nightingale Avenue	
Eastleigh - Town Centre & Swan Centre - Core Zone	
Eastleigh - Town Centre - Primary Zone	
Eastleigh - Town Centre - Secondary Zone	
Fair Oak - Sandy Lane / Latham Road	
Fair Oak - Village Centre	
Hamble - Coronation Parade	64
Hamble - The Square	
Hedge End - St Luke's Close / Shamblehurst Lane	
Hedge End - Village Centre - Primary Shopping Frontage	
Hedge End - Village Centre - Secondary Zone	74
Netley - Station Road	
Netley - Victoria Road	
West End - Townhill Centre	
West End - Village Centre	

Introduction

A revised version of the National Planning Policy Framework (NPPF) was published in February 2019. It addresses town and local centres within section 7 'Ensuring the Viability of Town Centres' whereby it's stated that planning policies and decisions should support the role that town centres¹ play at the heart of communities. This section further states that local authorities should: - Define a network and hierarchy of town centres, -Define the extent of town centres and primary shopping areas, and make clear the range of uses permitted in such locations, as part of a positive strategy for the future of each centre.

This paper is an update of the previous "Town Centre, Local Centres and Shopping Parades Details of Occupancy" Background Paper - November 2018 and provides an accurate picture of shopping frontages in Eastleigh Borough at January 2020. The survey work was undertaken in January 2020 by visiting all of the shopping centres and parades in the borough.

This background paper provides a basis for measuring the effectiveness of policies in the Eastleigh Borough Local Plan (2001-2011) at this juncture, until such time that the emerging local plan 2016-2036 which was recently subject to examination hearings is adopted. It provides useful information for determining planning applications, where policies 136.TC-139.TC are relevant. The definition of each shopping centre and parade therefore accords with the definitions of the Eastleigh Borough Local Plan (2001-2011).

Assumptions, Definitions and Notes

For the purpose of this study a shopping parade is defined as including no less than 3 retail premises in an unbroken frontage

The following information is given for each of the borough's centres :

- Retailer name and address of unit,
- Retail Type and use-class,
- Length of shop frontage in metres,

If the retail unit is vacant at the time of the survey, it is recorded as the use-class of the last known use.

Regarding the floor space for district and town centre locations, all measurements have been taken from the current VOA website information. The measurements have been rounded up for both Net and Gross floor space. The Net floor space refers to space designated for retail only use from the VOA website. Whereas the Gross floor space refers to all floor space within the premises as this can be changed to retail floor space at any time.

2

¹ Town centres are defined on the local authority's policies map, including the primary shopping area and areas predominantly occupied by main town centre uses within or adjacent to the primary shopping area. References to town centres or centres apply to city centres, town centres, district centres and local centres but exclude small parades of shops purely for neighbourhood significance. Unless they are identified as centres in the development plan, existing out-of-centre developments, comprising or including main town centre uses, do not constitute town centres.

Use Classes

The Use Class Order 1987, as amended, is used to categorise retail activity in the shopping areas. However, in April 2015 the Government amended the Use Class Order and reclassified betting offices, pay day loan shops and pawn brokers to sui generis uses. Previously these uses were classified as A2 'Financial and professional services' uses. Sui generis uses do not fall with any use class and planning permission is therefore required for the change of use of any property to this use. Please note that betting offices, pay day loan shops and pawn brokers previously recorded in occupancy surveys as A2 use will now be recorded as sui generis. The categories of use found in this survey include the following set out below. Further information on uses covered by the Use Class Order can be found on the Planning Portal website:

A1 – Shops

- Retail sale of goods to the public Shops,
- Post offices
- Travel agencies and ticket agencies, Hairdressers
- Funeral director and undertakers
- Domestic hire shops
- Dry cleaners,
- Sandwich bars Sandwiches or other cold food purchased and consumed off the premises
- Internet cafes.
- Hairdressers/Barbers

A2 – Financial and Professional Services

- Financial services Banks, Building Societies and Bureau de Change
- Professional services (Other than Health or Medical services.)
- Estate agents
- Employment agencies.

A3 – Restaurants and Cafes

• Restaurants and cafes – Use for the sale of food for consumption on the premises. Excludes Internet Cafes (now A1)

A4 – Drinking Establishments

• Use as a Public House, Wine-Bar or other drinking establishment.

A5 – Hot Food Takeaway

• Use for the sale of hot food for consumption off the premises.

B1 – Business

- Offices other then in use with Class A2 (Financial and professional services.)
- Research and Development Laboratories, Studios.
- Light Industry.

D1 – Non- Residential Institutions

 Medical and Health Services – Clinics and Health Centres, crèche, day nursery, day centres and consulting rooms (not attached to the Consultants or Doctors house)

- Museums
- Public libraries
- Art Galleries
- Exhibition halls
- Non-residential education and training centres
- Places of worship & religious instruction
- Church halls

D2 - Assembly and Leisure

- Cinema
- Concert hall
- Bingo hall
- Swimming baths
- Skating rink
- Gymnasium or area for other indoor sports or recreations, not involving motorised vehicles or firearms

Sui Generis

- Retail warehouse clubs,
- Amusement arcades
- Launderettes
- Petrol Filling stations
- Taxi businesses
- Car/ Vehicle Hire Businesses and the selling and displaying of motor vehicles
- Nightclubs
- Theatres
- Hostels
- Builder's yards
- Garden centres
- Beauty salons
- Betting shops
- Pay day lenders
- Pawn Brokers

Changes of use (i.e, a transfer from one class to another) require planning permission to regulate uses and locate them in suitable areas to minimise detrimental impacts. For example, takeaways may be restricted due to noise, fumes and opening hours.

In the larger retail areas of the Borough, primary and secondary retail areas are highlighted on the plans. This has been done to maintain A1 uses in the primary areas to enhance the variety of shops available to the public. Secondary retail areas are allocated to allow a greater range of non-A1 uses.

Shop frontages comprise the whole of the frontage of the premises including the doorway, except where the frontage is known to be "dead" - e.g., non-glazed. On corner properties the frontage includes the whole of the frontage and in most cases this wraps around the corner. The 26 shopping centres/parades are listed alphabetically in terms of their settlement location on the next page and shown on the following borough map.

4

List of Shopping Areas

Bishopstoke

- 1 Riverside Neighbourhood parade
- 2 Whalesmead Neighbourhood parade

Botley

3 Village Centre - Local centre

Bursledon

- 4 Lowford/Portsmouth Road Local centre
- 5 Pilands Centre Neighbourhood parade

Chandler's Ford

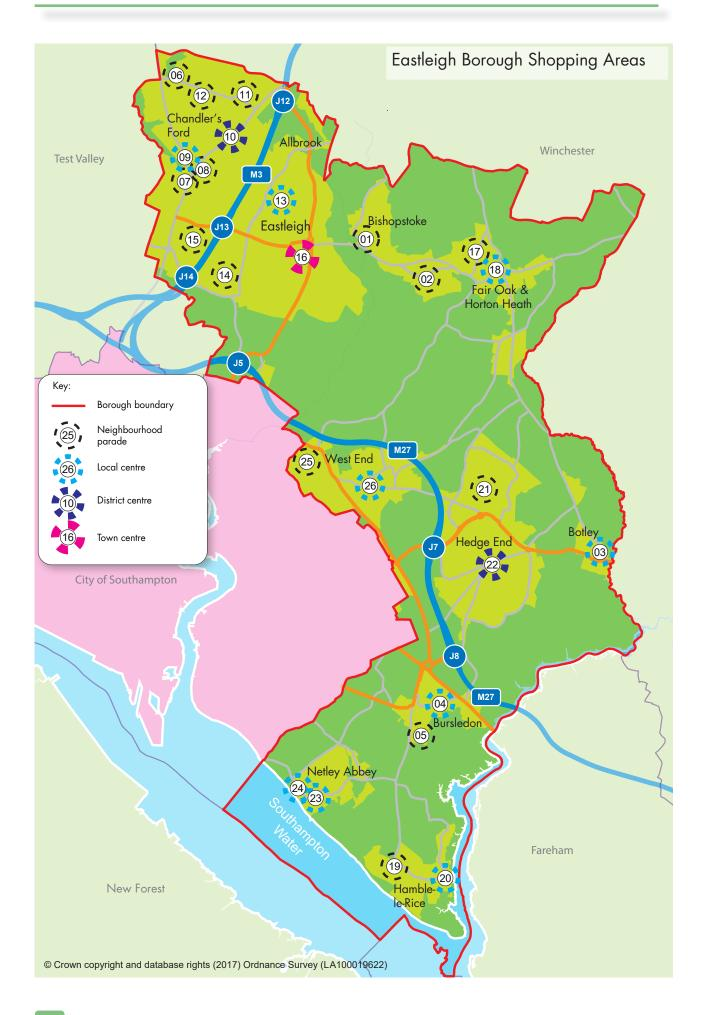
aler's For	ď
6	Ashdown Road - Neighbourhood parade
7	Bournemouth Road - Neighbourhood parade
8	Central Precinct - Neighbourhood parade
9	Hursley Road - Local centre
10	Fryern Arcade/The Mall/Winchester Road - District centre
	 Primary Shopping Frontage
	 Secondary Shopping Frontage
11	Hiltingbury Road (Eastern End) - Neighbourhood parade
12	Hiltingbury Road (Western End) - Neighbourhood parade

Eastleigh

- 13 Boyatt Shopping Centre, Shakespeare Road Local centre
- 14 Nightingale Avenue Neighbourhood parade
- 15 Falkland Road Neighbourhood parade
- 16 Town Centre & Swan Centre Town centre
 - Core Zone Shopping Frontage
 - Primary Zone Shopping Frontage
 - Secondary Zone Shopping Frontage

Fair Oak

	17	Sandy Lane/Latham Road - Neighbourhood parade
	18	Village Centre - Local centre
Hambl	е	
	19	Coronation Parade - Neighbourhood parade
	20	The Square - Local centre
Hedge	End	
	21	St. Luke's Close/Shamblehurst Lane - Neighbourhood parade
	22	Village Centre - District centre
		 Primary Shopping Frontage
		- Secondary Shopping Frontage
Netley		
	23	Station Road - Local centre
	24	Victoria Road - Local centre
West E	nd	
	25	Townhill Centre - Neighbourhood parade
	26	Village Centre - Local centre



Summary of Occupancy

Ref	Shopping area	% Occupancy	Shop front length (m)	%A1 frontage	% none A1 frontage	2018 % Occupancy	Change from 2018
1	Riverside	100%	47	47%	53%	100%	No Change
2	Whalesmead	100%	66	53%	47%	100%	No Change
3	Botley Village Centre	88%	196	48%	52%	95%	Loss
4	Portsmouth Rd	100%	88	49%	51%	94%	Gain
5	Pilands Centre	100%	12	67%	33%	100%	No Change
6	Ashdown Rd	100%	33	82%	18%	100%	No Change
7	Bournemouth Rd	81%	113	40%	60%	87%	Loss
8	Central Precinct	97%	177	42%	58%	97%	No Change
9	Hursley Road	85%	89	70%	30%	93%	Loss
10	Fryern Arcade*	97%	666	49%	49%	93%	Gain
11	Hiltingbury (East)	100%	97	68%	32%	100%	No Change
12	Hiltingbury (West)	100%	46	78%	22%	100%	No Change
13	Shakespeare Road	89%	87	51%	49%	100%	Loss
14	Falkland Road	91%	66	91%	9%	91%	No Change
15	Nightingale Avenue	83%	36	83%	17%	100%	Loss
16	Eastleigh Town Centre*	93%	1893	62%	37%	93%	No Change
17	Sandy Lane	91%	67	73%	27%	91%	No Change
18	Fair Oak Village Centre	97%	239	49%	51%	92%	Gain
19	Coronation Parade	100%	50	70%	30%	90%	Gain
20	Hamble Village Centre	94%	157	39%	61%	94%	No Change
21	St Luke's Close	100%	56	73%	27%	100%	No Change
22	Hedge End Village Centre*	87%	528	59%	42%	87%	No Change
23	Station Road	100%	51	76%	24%	100%	No Change
24	Victoria Road	80%	93	45%	55%	89%	Loss
25	Townhill Centre	100%	51	59%	41%	100%	No Change
26	West End Village Centre	100%	295	57%	43%	100%	No Change
	Totals 2019	91%	5300	60%	40%	96%	
	Totals 2018	96%	5300	61%	39%		

* for town and district centres, the combined score is for core and/or primary and secondary frontages

There is an average occupancy of 91% throughout the 26 identified shopping areas which is a decrease from the 2018 figure of 96%.

The amount of new shop frontage has equalled that being lost from shops being converted to homes so the overal total remains the same as that of 2018. The total A1 use class frontage (including vacant units) has dropped to 60%.

Of the 26 shopping areas the changes in occupancy were as follows:

- 16 remained as 2018 figures
- 4 increased occupancy compared to 2018
- 6 experienced decreased occupancy compared to 2018.

Bishopstoke - Riverside

Address	Retailer	Activity	Use Class	Shopping Frontage Length (m)
1 Riverside	Tasty House	Take-away	A5	9
2 Riverside	Tainted Souls & Clip Joint	Hairdressers & Tattooist	SG	5
3 Riverside	Oven Door Bakery	Bakery	A1	6
4 Riverside	Kashmir Tandoori	Take-away	A5	5
5 Riverside	Wainrights	Chemist	A1	5
2 Spring Lane	Residential	Changed to Residential	Res	-
4/6 Spring Lane	The Co-op	Convenience Store	A1	11
8 Spring Lane	Mike's Traditional Fish & Chips	Take-away	A5	6
Use Class	Shop Frontage Length/Use Class (m)	% of Frontage/Use Class in zone		
A1	22	47%		
A2				
A3				
A4				
A5	20	43%		

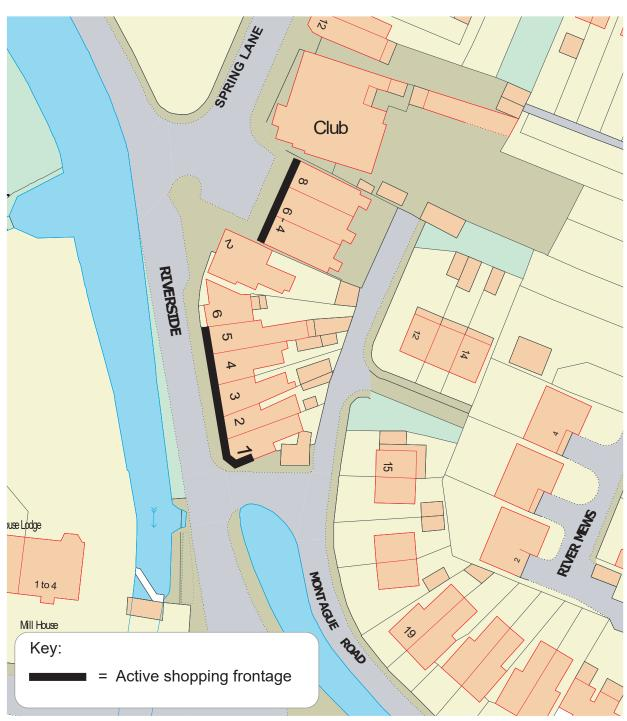
D1		
D2		
Sui Generis	5	11%
Vacant		
GRAND TOTAL	47	100%

Policy 139.TC of the Local Plan specifies a limit of 35% of the frontage length on non-Class A1 uses

% non A1 retail frontage taking into account the Use Class of the vacant units	53%
% non A1 retail frontage including vacant units regardless of their Use Class	53%

Percentage figures subject to rounding

Β1



© Crown copyright and database rights (2017) Ordnance Survey (LA100019622)

Shopping Frontage Policy Bishopstoke - Riverside



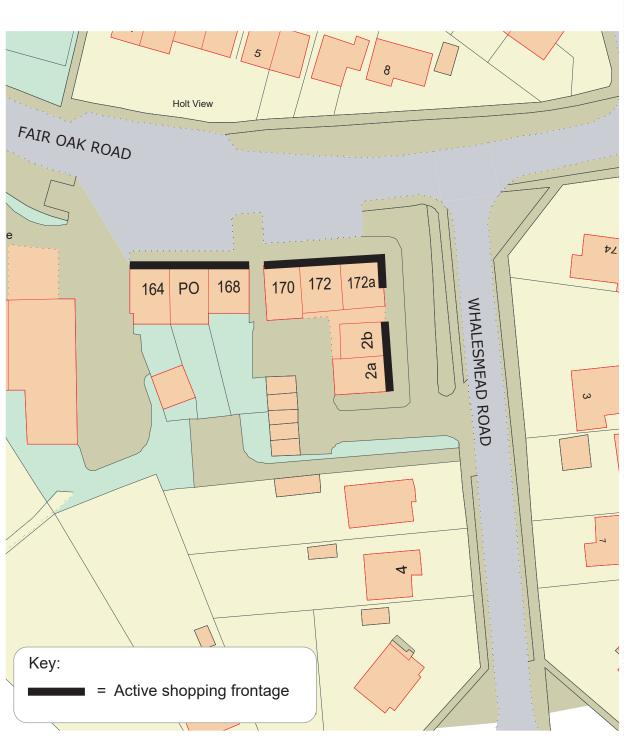
Bishopstoke - Whalesmead

Address	Retailer	Activity	Use Class	Shopping Frontage Length (m)
164 Fair Oak Road	Whalesmead Post Office	Post Office & Convenience Shop	A1	7
166 Fair Oak Road	Whalesmead Post Office	Post Office & Convenience Shop	A1	7
168 Fair Oak Road	Advanced Exterior Plastics	Double glazing	A1	7
170 Fair Oak Road	Golden Jade	Take-away	A5	7
172 Fair Oak Road	Touch of Spice	Take-away	A5	8
172a Fair Oak Road	Vic's Fish Bar	Take-away	A5	16
2a Whalesmead Road	Wessex Funeral Services	Funeral Directors & Undertakers	A1	7
2b Whalesmead Road	Vanity Lounge	Hair and Beauty Salon	A1	7

Use Class	Shop Frontage Length/Use Class (m)	% of Frontage/Use Class in zone
A1	35	53%
A2		
A3		
A4		
A5	31	47%
B1		
D1		
D2		
Sui Generis		
Vacant		
GRAND TOTAL	66	100%

Policy 139.TC of the Local Plan specifies a limit of 35% of the frontage length on non-Class A1 uses

% non A1 retail frontage taking into account the Use Class of the vacant units	47%
% non A1 retail frontage including vacant units regardless of their Use Class	47%



© Crown copyright and database rights (2017) Ordnance Survey (LA100019622)

Shopping Frontage Policy Bishopstoke - Whalesmead



Botley - Village Centre

1a High StThe Moving ShopStorage, Shipping & PackingA141b High StHidden AgendaLingerie StoreA152a High StSuper WokTake-awayA552b High StPurbani TandooriRestaurantA383 High StAzziniHairdresserA184 High StNimNails and beautySG65 High StBridal BoutiqueWedding DressesA176 High StViney's CaféCaféA347 High StRowlands PharmacyChemistA188 High StVacantFloristV(A1)49 High StThe DolphinPublic HouseA41210 High StThe Bugle InnPublic HouseA11111 High StGo-opConvenience Store and Post OfficeA15144 High StAusten's Hair DesignHairdresserA1515 High StReggina's Italian RestaurantRestaurantA41216 High StSacctuaryBeauty TherapistSG617 High StVacantHeadstones & memorialsV(A1)519L High StVacantBike shopA11213High StVacantClothesMai12144 High StAusten's Hair DesignHairdresserA1515 High StSacctuaryBeauty TherapistA1516 High StSacctuaryBeauty TherapistA15	Address	Retailer	Activity	Use Class	Shopping Frontage Length (m)
2a High StSuper WokTake-awayA552b High StPurbani TandooriRestaurantA383 High StAzziniHairdresserA184 High StNimNails and beautySG65 High StBridal BoutiqueWedding DressesA176 High StViney's CaféCaféA347 High StRowlands PharmacyChemistA188 High StVacantFloristV(A1)49 High StThe DolphinPublic HouseA41210 High StThe Bugle InnPublic HouseA41411 High StHallD1111112-14 High StCo-opConvenience Store and Post OfficeA1515 High StAusten's Hair DesignHairdresserA1515 High StSanctuaryBeauty TherapistSG617 High StThe Computer ManPC RepairsA1519 High StVacantHeadstones & memorialsV(A1)519 High StService de VeloBike shopA11214 High StVacantClothesV(A1)519 Ligh StVacantClothesV(A1)519 Ligh StVacantClothesV(A1)521 A High StVacantClothesNin421 A High StVacantClothesV(A1)519 Ligh StVacantClothesV(A1)5	1a High St	The Moving Shop	Storage, Shipping & Packing	A1	4
2b High StPurbani TandooriRestaurantA383 High StAzziniHairdresserA184 High StNimNails and beautySG65 High StBridal BoutiqueWedding DressesA176 High StViney's CaféCaféA347 High StRowlands PharmacyChemistA188 High StVacantFloristV(A1)49 High StThe DolphinPublic HouseA41210 High StThe Bugle InnPublic HouseA41411 High StHallD1111112-14 High StCo-opConvenience Store and Post OfficeA15144 High StAusten's Hair DesignHairdresserA1515 High StSanctuaryBeauty TherapistSG617 High StThe Computer ManPC RepairsA1519 High StVacantHeadstones & memorialsV(A1)519 High StService de VeloBike shopA11214 High StVacantClothesV(A1)519 High StVacantClothesV(A1)519 High StVacantBeauty TherapistD1421 High StVacantService de VeloBike shopA1519 High StVacantClothesMan4221 High StVacantClothesV(A1)5221 High StVacant<	1b High St	Hidden Agenda	Lingerie Store	A1	5
AugeAzziniHairdresserA184 High StNimNails and beautySG65 High StBridal BoutiqueWedding DressesA176 High StViney's CaféCaféA347 High StRowlands PharmacyChemistA188 High StVacantFloristV(A1)49 High StThe DolphinPublic HouseA41210 High StThe Bugle InnPublic HouseA41411 High StHallD1111112-14 High StCo-opConvenience Store and Post OfficeA1514a High StAusten's Hair DesignHairdresserA1515 High StSanctuaryBeauty TherapistG6516 High StThe Computer ManPC RepairsA15194 High StVacantHeadstones & memorialsV(A1)5194 High StVacantDit122194 High StVacantDit122194 High StVacantPC RepairsA15194 High StVacantPC RepairsA15194 High StVacantHardoge Stores & MemorialsV(A1)518-20 High StVacantDit4221 High StVacantColthesV(A1)518-20 High StVacantColthesV(A1)521-41 High StHartog Botley Dental CareDentistsDit4 </td <td>2a High St</td> <td>Super Wok</td> <td>Take-away</td> <td>A5</td> <td>5</td>	2a High St	Super Wok	Take-away	A5	5
High StNimNails and beautySG65 High StBridal BoutiqueWedding DressesA176 High StViney's CaféCaféA347 High StRowlands PharmacyChemistA188 High StVacantFloristV(A1)49 High StThe DolphinPublic HouseA41210 High StThe Bugle InnPublic HouseA41411 High StHallHallD11112-14 High StCo-opConvenience Store and Post OfficeA1515 High StReggina's Italian RestaurantRestaurantA41216 High StSanctuaryBeauty TherapistSG617 High StThe Computer ManPC RepairsA1519L High StVacantHeadstones & memorialsV(A1)519R High StVacantDentistsD1421 High StHartog Botley Dental CareDentistsD1421 High StHartog Botley Dental CareDentistsD1422 High StVacantClothesV(A1)524-26 High StNacantReauty SalonSG527 High StMax Plumbing SuppliesPlumbing SuppliesA1428 High StMax Plumbing SuppliesPlumbing SuppliesA1430 High St - Unit 1Carte MewsEstat AgentsA27	2b High St	Purbani Tandoori	Restaurant	A3	8
No Birlsh StBridal BoutiqueWedding DressA176 High StViney's CaféCaféA347 High StRowlands PharmacyChemistA188 High StVacantFloristV(A1)49 High StThe DolphinPublic HouseA41210 High StThe Bugle InnPublic HouseA41411 High StHallHallD11112-14 High StCo-opConvenience Store and Post OfficeA1514a High StAusten's Hair DesignHairdresserA1515 High StReggina's Italian RestaurantRestaurantA41216 High StSanctuaryBeauty TherapistSG617 High StThe Computer ManPC RepairsA1519L High StA H FreemantleFuneral DirectorsA1519L High StService de VeloBike shopA11221A High StHartog Botley Dental CareDentistsD1421 High StVacantClothesV(A1)518-20 High StVacantClothesV(A1)524-26 High StVacantBeauty SalonSG524-26 High StVacantTraditional Tea RoomsV(A3)424 High StVacantTraditional Tea RoomsV(A3)424 High StMax Plumbing SuppliesPlumbing suppliesA1425 High StMax Plumbing SuppliesPlumbing supp	3 High St	Azzini	Hairdresser	A1	8
6 High StViney's CaféCaféA347 High StRowlands PharmacyChemistA188 High StVacantFloristV(A1)49 High StThe DolphinPublic HouseA41210 High StThe DolphinPublic HouseA41411 High StHallHullD11112-14 High StCo-opConvenience Store and Post OfficeA15144 High StAusten's Hair DesignHairdresserA1515 High StReggina's Italian RestaurantRestaurantA41216 High StSanctuaryBeauty TherapistSG617 High StThe Computer ManPC RepairsA1519L High StA H FreemantleFuneral DirectorsA1519R High StService de VeloBike shopA11221A High StHartog Botley Dental CareDentistsD1421 High StVacantClothesV(A1)518-20 High StVacantDentistsD1421 High StHartog Botley Dental CareDentistsD1421 High StVacantClothesV(A1)524-26 High StHe Nil RoomsBeauty SalonSG527 High StVacantTraditional Tea RoomsV(A3)428 High StMax Plumbing SuppliesPlumbing suppliesA1430 High St- Unit 1ClorkesKagentsA27 </td <td>4 High St</td> <td>Nim</td> <td>Nails and beauty</td> <td>SG</td> <td>6</td>	4 High St	Nim	Nails and beauty	SG	6
T High StRowlands PharmacyChemistA187 High StRowlands PharmacyChemistA188 High StVacantFloristV(A1)49 High StThe DolphinPublic HouseA41210 High StThe Bugle InnPublic HouseA41411 High StHallHallD11112-14 High StCo-opConvenience Store and Post OfficeA1514a High StAusten's Hair DesignHairdresserA1515 High StReggina's Italian RestaurantRestaurantA41216 High StSanctuaryBeauty TherapistSG617 High StThe Computer ManPC RepairsA1519L High StA H FreemantleFuneral DirectorsA1518-20 High StService de VeloBike shopA11221A High StHartog Botley Dental CareDentistsD1421 High StVacantClothesV(A1)524-26 High StVacantClothesV(A1)524-26 High StVacantTraditional Tea RoomsV(A3)428 High StMax Plumbing SuppliesPlumbing suppliesA1430 High St - Unit 1Clarke MewsEstate AgentsA27	5 High St	Bridal Boutique	Wedding Dresses	A1	7
8 High StVacantFloristV(A1)49 High StThe DolphinPublic HouseA41210 High StThe Bugle InnPublic HouseA41411 High StHallHallD11112-14 High StCo-opConvenience Store and Post OfficeA1514a High StAusten's Hair DesignHairdresserA1515 High StReggina's Italian RestaurantRestaurantA41216 High StSanctuaryBeauty TherapistSG617 High StThe Computer ManPC RepairsA1519L High StA H FreemantleFuneral DirectorsA1519R High StService de VeloBike shopA11221A High StHartog Botley Dental CareDentistsD1421 High StVacantClothesV(A1)524-26 High StVacantBeauty SalonSG524-26 High StVacantThe Nail RoomsBeauty SalonK(A3)421 High StVacantTraditional Tea RoomsV(A3)422 High StVacantTraditional Tea RoomsX(A3)424 High StMax Plumbing SuppliesPlumbing suppliesA1430 High St-Unit 1Clarke MewsEstate AgentsA27	6 High St	Viney's Café	Café	A3	4
9 High StThe DolphinPublic HouseA41210 High StThe Bugle InnPublic HouseA41411 High StHallHallD11112-14 High StCo-opConvenience Store and Post OfficeA1514a High StAusten's Hair DesignHairdresserA1515 High StReggina's Italian RestaurantRestaurantA41216 High StSanctuaryBeauty TherapistSG617 High StThe Computer ManPC RepairsA1519L High StA H FreemantleFuneral DirectorsA1519R High StVacantHeadstones & memorialsV(A1)518-20 High StService de VeloBike shopA11221A High StHartog Botley Dental CareDentistsD1421 High StVacantClothesV(A1)524-26 High StVacantClothesV(A1)524-26 High StVacantThe Nail RoomsBeauty SalonSG527 High StVacantThe Nail RoomsPlumbing suppliesA1428 High St - Unit 1Clarke MewsPlumbing suppliesA14	7 High St	Rowlands Pharmacy	Chemist	A1	8
10 High StThe Bugle InnPublic HouseA41411 High StHallHallD11112-14 High StCo-opConvenience Store and Post OfficeA11214a High StAusten's Hair DesignHairdresserA1515 High StReggina's Italian RestaurantRestaurantA41216 High StSanctuaryBeauty TherapistSG617 High StThe Computer ManPC RepairsA1519L High StA H FreemantleFuneral DirectorsA1519R High StVacantHeadstones & memorialsV(A1)518-20 High StBervice de VeloBike shopA11221 High StHartog Botley Dental CareDentistsD1421 High StVacantClothesV(A1)522 High StVacantClothesV(A1)524-26 High StVacantThe Nail RoomsBeauty SalonSG527 High StVacantTraditional Tea RoomsV(A3)428 High StMax Plumbing SuppliesPlumbing suppliesA1430 High St - Unit 1Clarke MewsEstate AgentsA27	8 High St	Vacant	Florist	V(A1)	4
11 High StHallHallD11112-14 High StCo-opConvenience Store and Post OfficeA11214a High StAusten's Hair DesignHairdresserA1515 High StReggina's Italian RestaurantRestaurantA41216 High StSanctuaryBeauty TherapistSG617 High StThe Computer ManPC RepairsA1519L High StA H FreemantleFuneral DirectorsA1519R High StVacantHeadstones & memorialsV(A1)518-20 High StService de VeloBike shopA11221A High StHartog Botley Dental CareDentistsD1421 High StVacantClothesV(A1)524-26 High StVacantClothesV(A1)524-26 High StVacantTraditional Tea RoomsV(A3)428 High StMax Plumbing SuppliesPlumbing suppliesA1430 High St - Unit 1Clarke MewsEstate AgentsA27	9 High St	The Dolphin	Public House	A4	12
12-14 High StCo-opConvenience Store and Post OfficeA11214a High StAusten's Hair DesignHairdresserA1515 High StReggina's Italian RestaurantRestaurantA41216 High StSanctuaryBeauty TherapistSG617 High StThe Computer ManPC RepairsA1519L High StA H FreemantleFuneral DirectorsA1519R High StVacantHeadstones & memorialsV(A1)518-20 High StService de VeloBike shopA11221A High StHartog Botley Dental CareDentistsD1421 High StVacantClothesV(A1)524-26 High StVacantClothesV(A1)527 High StVacantTraditional Tea RoomsV(A3)428 High StMax Plumbing SuppliesPlumbing suppliesA1430 High St - Unit 1Clarke MewsEstate AgentsA27	10 High St	The Bugle Inn	Public House	A4	14
12-14 High StCo-opOfficeA11214a High StAusten's Hair DesignHairdresserA1515 High StReggina's Italian RestaurantRestaurantA41216 High StSanctuaryBeauty TherapistSG617 High StThe Computer ManPC RepairsA1519L High StA H FreemantleFuneral DirectorsA1519R High StVacantHeadstones & memorialsV(A1)518-20 High StService de VeloBike shopA11221A High StHartog Botley Dental CareDentistsD1421 High StVacantClothesV(A1)524-26 High StVacantBeauty SalonSG527 High StVacantTraditional Tea RoomsV(A3)428 High StMax Plumbing SuppliesPlumbing suppliesA1430 High St - Unit 1Clarke MewsEstate AgentsA27	11 High St	Hall	Hall	D1	11
15 High StReggina's Italian RestaurantRestaurantA41216 High StSanctuaryBeauty TherapistSG617 High StThe Computer ManPC RepairsA1519L High StA H FreemantleFuneral DirectorsA1519R High StVacantHeadstones & memorialsV(A1)518-20 High StService de VeloBike shopA11221A High StHartog Botley Dental CareDentistsD1421 High StVacantClothesV(A1)524-26 High StVacantBeauty SalonSG527 High StVacantTraditional Tea RoomsV(A3)428 High StMax Plumbing SuppliesPlumbing suppliesA1430 High St - Unit 1Clarke MewsEstate AgentsA27	12-14 High St	Со-ор		A1	12
16 High StSanctuaryBeauty TherapistSG617 High StThe Computer ManPC RepairsA1519L High StA H FreemantleFuneral DirectorsA1519R High StVacantHeadstones & memorialsV(A1)518-20 High StService de VeloBike shopA11221A High StHartog Botley Dental CareDentistsD1421 High StHartog Botley Dental CareDentistsD1422 High StVacantClothesV(A1)524-26 High StThe Nail RoomsBeauty SalonSG527 High StVacantTraditional Tea RoomsV(A3)428 High StMax Plumbing SuppliesPlumbing suppliesA1430 High St - Unit 1Clarke MewsEstate AgentsA27	14a High St	Austen's Hair Design	Hairdresser	A1	5
17 High StThe Computer ManPC RepairsA1519L High StA H FreemantleFuneral DirectorsA1519R High StVacantHeadstones & memorialsV(A1)518-20 High StService de VeloBike shopA11221A High StHartog Botley Dental CareDentistsD1421 High StHartog Botley Dental CareDentistsD1422 High StVacantClothesV(A1)524-26 High StThe Nail RoomsBeauty SalonSG527 High StVacantTraditional Tea RoomsV(A3)428 High StMax Plumbing SuppliesPlumbing suppliesA1430 High St - Unit 1Clarke MewsEstate AgentsA27	15 High St	Reggina's Italian Restaurant	Restaurant	A4	12
19L High StA H FreemantleFuneral DirectorsA1519R High StVacantHeadstones & memorialsV(A1)518-20 High StService de VeloBike shopA11221A High StHartog Botley Dental CareDentistsD1421 High StHartog Botley Dental CareDentistsD1422 High StVacantClothesV(A1)524-26 High StThe Nail RoomsBeauty SalonSG527 High StVacantTraditional Tea RoomsV(A3)428 High StMax Plumbing SuppliesPlumbing suppliesA1430 High St - Unit 1Clarke MewsEstate AgentsA27	16 High St	Sanctuary	Beauty Therapist	SG	6
19R High StVacantHeadstones & memorialsV(A1)518-20 High StService de VeloBike shopA11221A High StHartog Botley Dental CareDentistsD1421 High StHartog Botley Dental CareDentistsD1422 High StVacantClothesV(A1)524-26 High StThe Nail RoomsBeauty SalonSG527 High StVacantTraditional Tea RoomsV(A3)428 High StMax Plumbing SuppliesPlumbing suppliesA1430 High St - Unit 1Clarke MewsEstate AgentsA27	17 High St	The Computer Man	PC Repairs	A1	5
18-20 High StService de VeloBike shopA11221A High StHartog Botley Dental CareDentistsD1421 High StHartog Botley Dental CareDentistsD1422 High StVacantClothesV(A1)524-26 High StThe Nail RoomsBeauty SalonSG527 High StVacantTraditional Tea RoomsV(A3)428 High StMax Plumbing SuppliesPlumbing suppliesA1430 High St - Unit 1Clarke MewsEstate AgentsA27	19L High St	A H Freemantle	Funeral Directors	A1	5
21A High StHartog Botley Dental CareDentistsD1421 High StHartog Botley Dental CareDentistsD1422 High StVacantClothesV(A1)524-26 High StThe Nail RoomsBeauty SalonSG527 High StVacantTraditional Tea RoomsV(A3)428 High StMax Plumbing SuppliesPlumbing suppliesA1430 High St - Unit 1Clarke MewsEstate AgentsA27	19R High St	Vacant	Headstones & memorials	V(A1)	5
21 High StHartog Botley Dental CareDentistsD1422 High StVacantClothesV(A1)524-26 High StThe Nail RoomsBeauty SalonSG527 High StVacantTraditional Tea RoomsV(A3)428 High StMax Plumbing SuppliesPlumbing suppliesA1430 High St - Unit 1Clarke MewsEstate AgentsA27	18-20 High St	Service de Velo	Bike shop	A1	12
22 High StVacantClothesV(A1)524-26 High StThe Nail RoomsBeauty SalonSG527 High StVacantTraditional Tea RoomsV(A3)428 High StMax Plumbing SuppliesPlumbing suppliesA1430 High St - Unit 1Clarke MewsEstate AgentsA27	21A High St	Hartog Botley Dental Care	Dentists	D1	4
24-26 High StThe Nail RoomsBeauty SalonSG527 High StVacantTraditional Tea RoomsV(A3)428 High StMax Plumbing SuppliesPlumbing suppliesA1430 High St - Unit 1Clarke MewsEstate AgentsA27	21 High St	Hartog Botley Dental Care	Dentists	D1	4
27 High StVacantTraditional Tea RoomsV(A3)428 High StMax Plumbing SuppliesPlumbing suppliesA1430 High St - Unit 1Clarke MewsEstate AgentsA27	22 High St	Vacant	Clothes	V(A1)	5
28 High StMax Plumbing SuppliesPlumbing suppliesA1430 High St - Unit 1Clarke MewsEstate AgentsA27	24-26 High St	The Nail Rooms	Beauty Salon	SG	5
30 High St - Unit 1Clarke MewsEstate AgentsA27	27 High St	Vacant	Traditional Tea Rooms	V(A3)	4
5	28 High St	Max Plumbing Supplies	Plumbing supplies	A1	4
32 High St Vancat Gift Shop V(A1) 5	30 High St - Unit 1	Clarke Mews	Estate Agents	A2	7
	32 High St	Vancat	Gift Shop	V(A1)	5

Use Class	Shop Frontage Length/Use Class (m)	% of Frontage/Use Class in zone
A1	75	38%
A2	7	4%
A3	12	6%
A4	38	19%
A5	5	3%
B1		
D1	19	10%
D2		
Sui Generis	17	9%
Vacant	23	12%
GRAND TOTAL	196	100%

Botley - Village Centre (Cont.)

Policy 139.TC of the Local Plan specifies a limit of 35% of the frontage length on non-Class A1 uses

% non A1 retail frontage taking into account the Use Class of the vacant units52%% non A1 retail frontage including vacant units regardless of their Use Class62%Percentage figures subject to rounding62%



Shopping Frontage Policy Botley - Village Centre



Local Centre

Bursledon - Lowford/Portsmouth Road

Address	Retailer	Activity	Use Class	Shopping Frontage Length (m)
1-2 Portsmouth Rd	Manns & Manns	Estate Agents	A2	8
Portsmouth Rd	Lowford Indian Takeaway	Take-away	A5	4
Portsmouth Rd	Kutz 'n' beauty	Hairdressers	A1	4
Old Lloyds Bank Building, Portsmouth Rd	Nigels	Men's Hairdressers	A1	4
Portsmouth Rd	Pomodoro	Takeaway	A5	5
Portsmouth Rd	Golden Boat	Takeaway	A5	4
Portsmouth Road	Linda Carpenter	Photography Studio	A2	3
Portsmouth Rd	Lowford Fish Bar	Take-away	A5	6
Portsmouth Rd	Chambers	Estate Agents	A2	4
Walker Cousins House	Revitalise	Charity Shop	A1	8
Walker Cousins House	Brambles Estate Agents	Estate Agents	A2	4
Oaktree House	Angela Holidays	Travel Agents	A1	10
Portsmouth Rd	Bursledon Hand Car Wash	Car Valeting	SG	7
Portsmouth Road	One Stop Shop	Local Supermarket	A1	17

Use Class	Shop Frontage Length/Use Class (m)	% of Frontage/Use Class in zone
A1	43	49%
A2	19	22%
A3		
A4		
A5	19	22%
B1		
D1		
D2		
Sui Generis	7	8%
Vacant		
GRAND TOTAL	88	100%

Policy 139.TC of the Local Plan specifies a limit of 35% of the frontage length on non-Class A1 uses

% non A1 retail frontage taking into account the Use Class of the vacant units	51%
% non A1 retail frontage including vacant units regardless of their Use Class	51%



© Crown copyright and database rights (2017) Ordnance Survey (LA100019622)

Shopping Frontage Policy Bursledon - Lowford / Portsmouth Road



Local Centre

Bursledon - Pilands Centre

Address	Retailer	Activity	Use Class	Shopping Frontage Length (m)
11b Chamberlayne Road	Pilands News Market	News Agent	A1	4
20 Chamberlayne Road	Restyle	Hair Dresser	A1	4
22 Chamberlayne Road	Hong Kong Chef	Take Away	A3	4

TOTAL	Shop Frontage Length/Use Class (m)	% of Frontage/Use Class in zone
Al	8	67%
A2		
A3	4	33%
A4		
A5		
B1		
D1		
D2		
Sui Generis		
Vacant		
GRAND TOTAL	12	100%

Policy 139.TC of the Local Plan specifies a limit of 35% of the frontage length on non-Class A1 uses

nontage length of hon-class AI uses	
% non A1 retail frontage taking into account the Use Class of the vacant units	
% non A1 retail frontage including vacant units regardless of their Use Class	



© Crown copyright and database rights (2017) Ordnance Survey (LA100019622)

Shopping Frontage Policy Bursledon - Pilands Centre



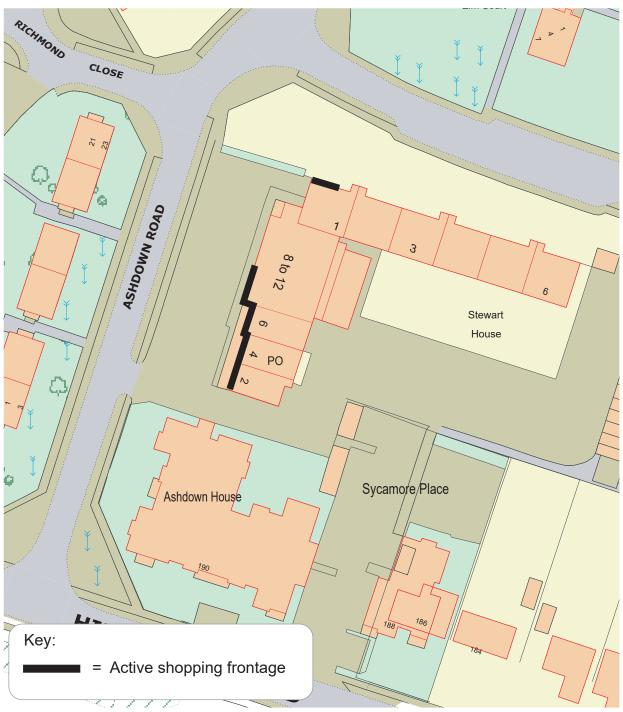
Chandler's Ford - Ashdown Road

Address	Retailer	Activity	Use Class	Shopping Frontage Length (m)
1 Stewart House, Sycamore Ave.	Snips Hair Design	Hairdressers	A1	6
2 Ashdown Road	Ashdown Oriental Take-away	Take-away	A5	6
4 Ashdown Road	Post Office	Post Office	A1	6
6 Ashdown Road	DEVA	Hairdressers	A1	6
8-12 Ashdown Road	Tesco Express	Convenience Store	A1	9

TOTAL	Shop Frontage Length/Use Class (m)	% of Frontage/Use Class in zone
A1	27	82%
A2	-	-
A3	-	-
A4	-	-
A5	6	18%
B1	-	-
D1	-	-
D2	-	-
Sui Generis	-	-
Vacant	-	-
GRAND TOTAL	33	100%

Policy 139.TC of the Local Plan specifies a limit of 35% of the frontage length on non-Class A1 uses

% non A1 retail frontage taking into account the Use Class of the vacant units	18%
% non A1 retail frontage including vacant units regardless of their Use Class	18%



© Crown copyright and database rights (2017) Ordnance Survey (LA100019622)

Shopping Frontage Policy Chandler's Ford - Ashdown Road



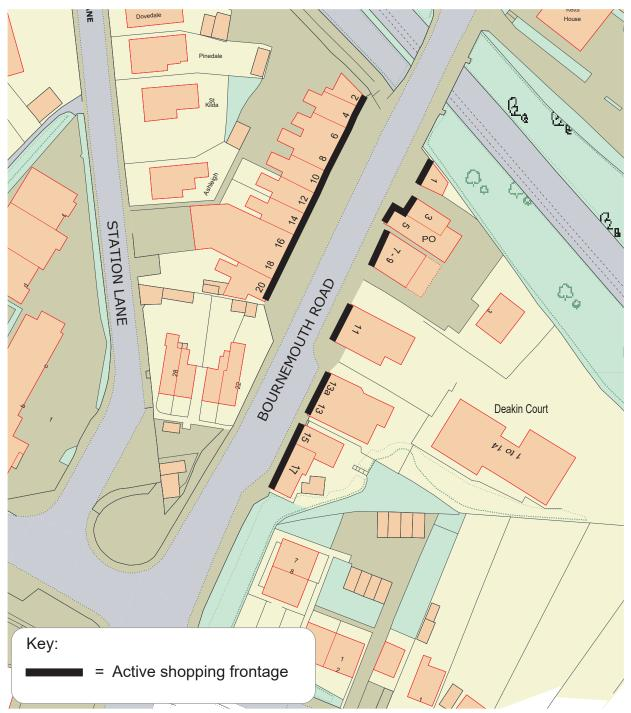
Chandler's Ford - Bournemouth Road

Address	Retailer	Activity	Use Class	Shopping Frontage Length (m)
1 Bournemouth Rd	Nail Look	Nail Bar	A1	6
2 Bournemouth Rd	Chinese Medical Centre	Herbal Medicine	A1	3
4 Bournemouth Rd	Marmaris Grill	Take-away	A5	6
5 Bournemouth Rd	Maya	Indian Restaurant	A3	12
6 Bournemouth Rd	Jalalabad Balti House	Take-away	A5	6
7-9 Bournemouth Rd	Knight & Goodhead Chartered Accountants	Accountants	A2	9
8 Bournemouth Rd	Fanellis Famous Pizza	Take-away	A5	5
10 Bournemouth Rd	Barber Shop	Barbers	A1	5
11 Bournemouth Rd	Go Physio	Shop & physiotherapy	D1	9
12 Bournemouth Rd	VACANT	Area Office	V(B1)	6
13 Bournemouth Rd	The Munch Box	Sandwiches	A1	3
13a Bournemouth Rd	His & Kids Shops	Men/ Children's Hairdresser	A1	7
14 Bournemouth Rd	New Golden Wok	Take-away	A5	6
15 Bournemouth Rd	Vacant	Vacant	V(A1)	5
16-18 Bournemouth Rd	Vacant	Vacant	V(A1)	10
17 Bournemouth Rd	Art Deco Café	Café	A3	9
20 Bournemouth Rd	Charles Baynam Ltd	Butcher	A1	6

TOTAL	Shop Frontage Length/ Use Class (m)	% of Frontage/Use Class in zone
Al	30	27%
A2	9	8%
A3	21	19%
A4		
A5	23	20%
B1		
D1	9	8%
D2		
Sui Generis		
Vacant	21	19%
GRAND TOTAL	113	100%

Policy 139.TC of the Local Plan specifies a limit of 35% of the frontage length on non-Class A1 uses

% non A1 retail frontage taking into account the Use Class of the vacant units	60%
% non A1 retail frontage including vacant units regardless of their Use Class	73%



© Crown copyright and database rights (2017) Ordnance Survey (LA100019622)

Shopping Frontage Policy Chandler's Ford - Bournemouth Road



Chandler's Ford - Central Precinct

Address	Retailer	Activity	Use Class	Shopping Frontage Length (m)
Unit 1, The Central Precinct	Steel Tank Ale House	Bar	A4	6
Units 2, The Central Precinct	Genius Escape Room	Games Room	SG	5
Unit 3, The Central Precinct	Alexander Keen & Nationwide	Estate Agent/ Building Society	A2	5
Unit 4, The Central Precinct	KUMON Maths and English	Tutoring Service	SG	5
Unit 5, The Central Precinct	Oakley and Norman	Bathroom Showroom	A1	12
Unit 6, The Central Precinct	Online PC Support	Office	A2	6
Unit 7, The Central Precinct	Langford & Charles	Independent sales and lettings	A2	5
Unit 8, The Central Precinct	Goodies Fish and Chips	Take-away	A5	6
Unit 9, The Central Precinct	Basepoint Pilates	Pilates Studio	D2	5
Unit 10, The Central Precinct	Studio Twenty3	Personal Training	D1	6
Unit 11, The Central Precinct	Tatau Lounge	Tattoo Parlour	SG	5
Unit 12, The Central Precinct	Ashton House	Office	A2	5
Unit 13, The Central Precinct	Vacant	Vacant	V(A1)	5
Unit 14, The Central Precinct	China Wok	Take-away	A5	5
Unit 15, The Central Precinct	Mens World	Hairdressers	A1	5
Unit 16, The Central Precinct	Bengal Spice	Take-away	A5	5
Unit 17, The Central Precinct	The Racecentre Drivers Challenge	Formula One Racing Centre	SG	7
Unit 18, The Central Precinct	Urban Eden Beauty	Nails and Beauty Treatments	SG	5
Unit 20, The Central Precinct	D & G Hairdressers	Hairdressers	A1	5
Unit 21, The Central Precinct	Choices	Curtains and Blinds	A1	11
Unit 22, The Central Precinct	From Old to New	Furniture	A1	5
Unit 23, The Central Precinct	Special Thai Restaurant	Restaurant	A3	5
Unit 24, The Central Precinct	Richard Small & Co	Chartered Accountants	A2	5
Unit 25, The Central Precinct	The French Baguette Connection	Sandwich Shop	A1	5
Unit 26, The Central Precinct	Body 2 Sole Clinic	Osteopathy & Podiatry	D1	6
Unit 27, The Central Precinct	Scarlet Ribbons	Hairdressers	A1	5
Unit 28, The Central Precinct	Up and Running	Sports shoes & clothes	A1	6
Unit 29, The Central Precinct	Leela Thai Massage	Thai Massage	SG	6

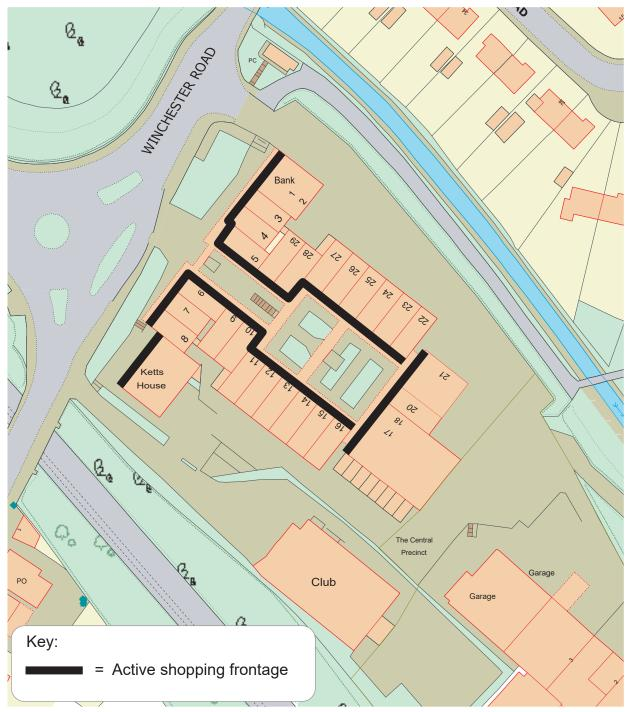
TOTAL	Shop Frontage Length/ Use Class (m)	% of Frontage/Use Class in zone
Al	69	39%
A2	26	15%
A3	5	3%
A4	6	3%
A5	16	9%
B1		
D1	12	7%
D2	5	3%
Sui Generis	33	19%
Vacant	5	3%
GRAND TOTAL	177	100%

Chandler's Ford - Central Precinct (Cont.)

Policy 139.TC of the Local Plan specifies a limit of 35% of the frontage length on non-Class A1 uses

% non A1 retail frontage taking into account the Use Class of the vacant units	58%
% non A1 retail frontage including vacant units regardless of their Use Class	61%

Page deliberately left blank



© Crown copyright and database rights (2017) Ordnance Survey (LA100019622)

Shopping Frontage Policy Chandler's Ford - Central Precinct



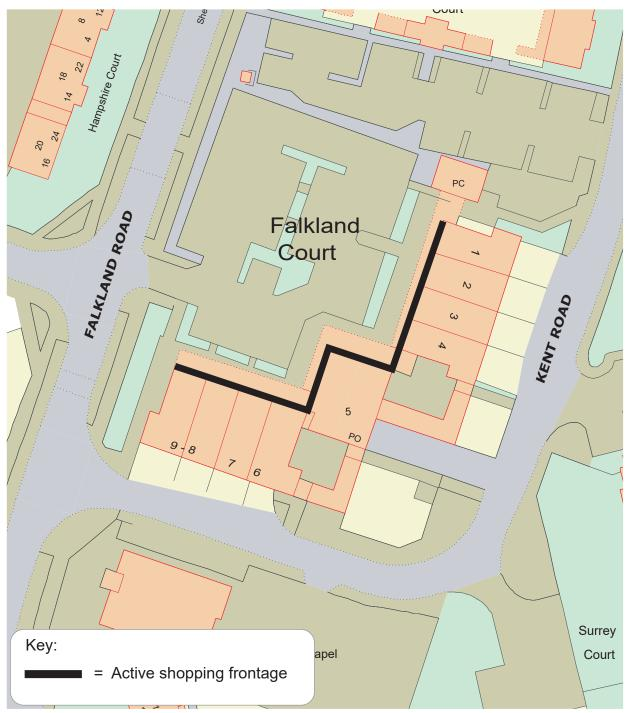
Chandler's Ford - Falkland Road

Address	Retailer	Activity	Use Class	Shopping Frontage Length (m)
1 Falkland Court	Falkland Pharmacy	Chemist	A1	5
2 Falkland Court	Vanity Lounge	Hairdressers	A1	6
3 Falkland Court	Carers Together	Charity Shop	A1	6
4 Falkland Court	Vacant	Vacant	V(A1)	6
5 Falkland Court	The Co-op & Post Office	Convenience Store	A1	20
6 Falkland Court	First Call Heating Showroom	Heating Showroom	A1	5
7 Falkland Court	Chip Stop	Take Away	A5	6
8 Falkland Court	Dream Doors	Kitchen Refurbishment	A1	6
9 Falkland Court	Matt's Bakery	Bakery	A1	6

TOTAL	Shop Frontage Length/Use Class (m)	% of Frontage/Use Class in zone
Al	54	82%
A2		
A3		
A4		
A5	6	9%
B1		
D1		
D2		
Sui Generis		
Vacant	6	9%
GRAND TOTAL	66	100%

Policy 139.TC of the Local Plan specifies a limit of 35% of the frontage length on non-Class A1 uses

% non A1 retail frontage taking into account the Use Class of the vacant units	9%
% non A1 retail frontage including vacant units regardless of their Use Class	18%



© Crown copyright and database rights (2017) Ordnance Survey (LA100019622)

Shopping Frontage Policy Chandler's Ford- Falkland Road



Chandler's Ford - Fryern Arcade/The Mall/Winchester Road -Primary Shopping Frontage

Address	Retailer	Activity	Use Class	Shopping Frontage Length (m)
1 Fryern Arcade	Costa	Coffee Shop	A3	13
2 Fryern Arcade	Costa	Coffee Shop	A3	5
3-5 Fryern Arcade	Boots Pharmacy	Dispensing Chemist	A1	16
6 Fryern Arcade	WH Smith Local & Post Office	Newsagent	A1	5
7 Fryern Arcade	WH Smith Local & Post Office	Newsagent	A1	5
8-9 Fryern Arcade	Robin James Lighting& Design	Shop	A1	8
10 Fryern Arcade	Waffles & Cream	Cafe	A3	5
11 Fryern Arcade	Age UK	Charity Shop	A1	5
12 Fryern Arcade	Chandlers Barbers	Soft Furnishings	A1	5
13 Fryern Arcade	Rawlings Opticians	Opticians	A1	5
14 Fryern Arcade	Rawlings Opticians	Opticians	A1	5
15 Fryern Arcade	Fryern Stationers	Stationers	A1	5
16 Fryern Arcade	Tidal Vape	Vape Shop	A1	5
17 Fryern Arcade	D&G Hardware	Hardware Store	A1	5
18 Fryern Arcade	D&G Hardware	Hardware Store	A1	5
19 Fryern Arcade	The Flower Shop	Florist	A1	16
Units 1-2 The Mall	Vacant	Building Society	V(A2)	11
Unit 3 The Mall	Morris Dibben	Estate Agents	A2	17
Unit 4/5 The Mall	Leightons Opticians	Opticians	A1	9
Unit 6 The Mall	Florida Homes	Holiday home sales and rental	A2	5
Unit 7 The Mall	Fryern Foot Clinic	Chiropody and Podiatry Care	D1	5
Unit 8 The Mall	Marie Curie	Charity Shop	A1	9
Unit 9 The Mall	Hair at Monroe's	Hairdresser	A1	5
Unit 10 The Mall	PN Nails	Nail car bar	A1	5
Unit 11 The Mall	County Locksmiths Security	Locksmith	A1	5
Unit 12 The Mall	Card Gallery	Cards/Gifts	A1	12
Unit 13 The Mall	Wessex Cancer Trust	Charity Shop	A1	5
Unit 14 The Mall	Wessex Cancer Trust	Charity Shop	A1	5
Unit 15 The Mall	Nim Beauty	Beauty	SG	5
105 Winchester Rd	Wilton Flooring	Carpet shop	A1	10
107 Winchester Rd	The Men's Room	Hairdressers	A1	5
109 Winchester Rd	Peter A Bryant	Dry Cleaners	A1	5
111 Winchester Rd	Со-ор	Supermarket	A1	22
113 Winchester Rd	Barclays	Bank	A2	7
114 Winchester Rd	Halfway Inn	Public House	A4	24

Chandler's Ford - Fryern Arcade/The Mall/Winchester Road -Primary Shopping Frontage (Cont.)

Address	Floorspace Net (ft²)	Floorspace Net (m²)	Floorspace Gross (ft²)	Floorspace Gross (m²)	VOA Ref no.
1 Fryern Arcade	936	87	958	89	700288756010
2 Fryern Arcade	624	58	646	60	700288902296
3- 5 Fryern Arcade	1,862	173	3,305	307	700288902345
6 Fryern Arcade	624	58	1,098	102	700288900623
7 Fryern Arcade	614	57	1,098	102	700288902298
8-9 Fryern Arcade	2,637	245	3,907	363	700288900630
10 Fryern Arcade	474	44	1,421	132	700288900627
11 Fryern Arcade	538	50	538	50	700288900628
12 Fryern Arcade	538	50	1,862	173	700288900629
13 Fryern Arcade	506	47	506	47	700288900632
14 Fryern Arcade	538	50	538	50	700288900633
15 Fryern Arcade	549	51	549	51	700288756150
16 Fryern Arcade	549	51	549	51	700235006160
17 Fryern Arcade	506	47	797	74	700288900634
18 Fryern Arcade	291	27	226	21	700288900635
19 Fryern Arcade	667	62	743	69	700288900636
Units 1-2 The Mall	1,453	135	1,453	135	700288902108
Unit 3 The Mall	872	81	861	80	700288901959
Unit 4/5 The Mall	1,055	98	1,033	96	700288901960
Unit 6 The Mall	872	81	872	81	700288902962
Unit 7 The Mall	872	81	872	81	700288902963
Unit 8 The Mall	560	52	560	52	700288901963
Unit 9 The Mall	506	47	506	47	700288908009
Unit 10 The Mall	527	49	527	49	700288908010
Unit 11 The Mall	549	51	549	51	700288901966
Unit 12 The Mall	657	61	657	61	700288901967
Unit 13 The Mall	624	58	624	58	700288901968
Unit 14 The Mall	603	56	624	58	700288901969
Unit 15 The Mall	624	58	624	58	700288901970
105 Winchester Rd	689	64	829	77	700288902247
107 Winchester Rd	377	35	431	40	700288901110
109 Winchester Rd	603	56	807	75	700288902248
111 Winchester Rd	9,483	881	13,455	1250	700288902249
113 Winchester Rd	1,582	147	2,056	191	700288902400
114 Winchester Rd					700288900672

Chandler's Ford - Fryern Arcade/The Mall/Winchester Road -Primary Shopping Frontage (Cont.)

Address	Retailer	Activity	Use Class	Shopping Frontage Length (m)
119 Winchester Rd	Fryern Dental Practise	Dental Practise	D1	5
Oakmount House Gnd Flr, Oakmount Road	Lloyds/TSB	Bank	A2	20
1-5 Oakmount Rd	Waitrose	Supermarket	A1	47

Use Class	Shop Frontage Length/Use Class (m)	% of Frontage/Use Class in zone
A1	252	67%
A2	49	13%
A3	23	6%
A4	24	6%
A5		
B1		
D1	10	3%
D2		
Sui Generis	5	1%
Vacant	11	3%
GRAND TOTAL	374	100%

Policy 137.TC of the Local Plan specifies a limit of 20% of the frontage length on non-Class A1 uses

% non A1 retail frontage taking into account the Use Class of the vacant units	33%
% non A1 retail frontage including vacant units regardless of their Use Class	33%

Chandler's Ford - Fryern Arcade/The Mall/Winchester Road - Primary Shopping Frontage (Cont.)

Address	Floorspace Net (ft ²)	Floorspace Net (m ²)	Floorspace Gross (ft²)	Floorspace Gross (m ²)	VOA Ref no.
Oakmount House Gnd Flr, Oakmount Road	1,755	163	1,755	163	700288902270
1-5 Oakmount Rd	39,795	3697	39,795	3697	700258150010



© Crown copyright and database rights (2017) Ordnance Survey (LA100019622)

Shopping Frontage Policy Chandler's Ford - Fryern Arcade / The Mall / Winchester Road



District Centre

Chandler's Ford - Fryern Arcade/The Mall/Winchester Road -Secondary Shopping Frontage

Address	Retailer	Activity	Use Class	Shopping Frontage Length (m)
93a Winchester Rd	The Hampshire Tile Centre	Tile Shop	A1	6
93b Winchester Rd	Dominos	Take-away	A5	6
94 Winchester Rd	Sparks Ellison	Estate Agents	A2	7
95a Winchester Rd	Sunrise Balti Restaurant	Restaurant	A3	6
95b Winchester Rd	Rocco's Pizza	Take-away	A5	6
96 Winchester Rd	Concorde Insurance Services	Financial Services	A2	7
97 Winchester Rd	Mandarin Garden	Take-away	A5	5
98 Winchester Rd	Fox & Sons	Estate Agent	A2	4
99 Winchester Rd	David's Fish Bar	Take-away	A5	5
100 Winchester Rd	Jonathan Rees	Estate Agents	A2	6
101 Winchester Rd	Computer Repair Centre	PC and laptop repair centre	A1	6
102 Winchester Rd	Solent Mind Spa	Beauty Salon	SG	4.5
103 Winchester Road Unit 1	LA Dog Grooming	Dog Grooming Parlour	SG	10
103 Winchester Road Unit 2	Barber Co	Hairdressers	A1	9
103 Winchester Road Unit 3	Helen Whitehouse	Hairdressers	A1	9
103 Winchester Road Unit 4	A Touch of Class	Dry Cleaners	A1	5
104 Winchester Rd	Residential	Residential		
106 Winchester Rd	The Point of Health	Osteopathy	D1	4.5
108 Winchester Rd	Residential	Residential		
110 Winchester Rd	Go Global Travel Health	Travel Health Clinic	D1	4.5
112 Winchester Rd	Emily Jones	Hairdressers	A1	4.5
121 Winchester Rd	Goadsby	Estate Agent	A2	8
123 Winchester Rd	Spec Savers	Optitions	A2	10
125 Winchester Road	Rothmans Chartered Accountants	Accountants	A2	7
130 Winchester Road- Shell	Select/Shell	Convenience Store	A1	20
130 Winchester Rd- Kwick Fit	Kwick Fit	Garage	SG	35
132a Winchester Road	Ocean World Travel	Travel Agents	A2	6
132b Winchester Road	Accord Accountants	Accountants	A2	6
7-13 Oakmount Rd	Pets Corner	Pet Shop	A1	14
13 Oakmount Road	Charters Estate Agents	Estate Agents	A2	14
15 Oakmount Road	Coral Bookmakers	Bookmakers	SG	9
17 Oakmount Road	Smile Dental Care	Dental Surgery	D1	10
2-4 Brownhill Rd	Co-op Funeral Care	Funeral Parlour	A1	14

Chandler's Ford - Fryern Arcade/The Mall/Winchester Road -Secondary Shopping Frontage (Cont.)

Address	Retailer	Activity	Use Class	Shopping Frontage Length (m)
6 Brownhill Rd	Discover Magazine	Print Room	A2	12
8 Brownhill Rd	Eric Robinson Solicitors	Solicitors	A2	12

TOTAL	Shop Frontage Length/Use Class (m)	% of Frontage/Use Class in zone
A1	87.5	30%
A2	99	34%
A3	6	2%
A4		
A5	22	8%
B1		
D1	19	7%
D2		
Sui Generis	58.5	20%
Vacant		
GRAND TOTAL	292	100%

Policy 138.TC of the Local Plan permits the change to A2, A3 or club, leisure or cultural uses. A proposal for an A5 use should also comply with policy 142.TC

% non A1 retail frontage taking into account the Use Class of the vacant units	70%
% non A1 retail frontage including vacant units regardless of their Use Class	70%

Chandler's Ford - Hiltingbury Road (Eastern End)

Address	Retailer	Activity	Use Class	Shopping Frontage Length (m)
32 Hiltingbury Rd	Atkinsons Chartered Accountants	Accountants	A2	5
34 Hiltingbury Rd	Norris and Fisher	Insurance Brokers	A2	8
36 Hiltingbury Rd	Premier Express	Convenience Store	A1	6
42 Hiltingbury Rd	The Hamshire Florist	Florist	A1	4
44 Hiltingbury Rd	First Class Dry Cleaners	Dry Cleaners	A1	5
46 Hiltingbury Rd	Cocoon	Clothes Shop	A1	5
48 Hiltingbury Rd	Mantra Room	Yoga & Body Shop	D1	4
54 Hiltingbury Rd	Britannia Windows	Windows & Conservatories	A1	14
56-60, 64-66 Hiltingbury Rd	The Picture Framing Shop/Arts and Crafts Centre	Picture Frames/Art shop	A1	19
68 Hiltingbury Rd	Hot Heads	Hairdressers	A1	13
68a Hiltingbury Rd	Caroline's Beauty Salon	Beauty Salon	SG	8
70 Hiltingbury Rd	Hiltingbury Chiropractic	Chiropractors	D1	6

TOTAL	Shop Frontage Length/Use Class (m)	% of Frontage/Use Class in zone
A1	66	68%
A2	13	13%
A3		
A4		
A5		
B1		
D1	10	10%
D2		
Sui Generis	8	8%
Vacant		
GRAND TOTAL	97	100%

Policy 139.TC of the Local Plan specifies a limit of 35% of the frontage length on non-Class A1 uses

% non A1 retail frontage taking into account the Use Class of the vacant units	32%
% non A1 retail frontage including vacant units regardless of their Use Class	32%



© Crown copyright and database rights (2017) Ordnance Survey (LA100019622)

Shopping Frontage Policy Chandler's Ford - Hiltingbury Road (Eastern End)



Neighbourhood Parade

Chandler's Ford - Hiltingbury Road (Western End)

Address	Retailer	Activity	Use Class	Shopping Frontage Length (m)
75 Hiltingbury Rd	West One	Hairdressers	A1	7
79-83 Hiltingbury Rd	Andersons Newsagents	Newsagent	A1	10
87-91 Hiltingbury Rd	Bay Leaves Larder/ Delicatessen	Convenience Store/Café	A1	13
95 Hiltingbury Rd	Day Lewis Pharmacy	Pharmacy	A1	6
99 Hiltingbury Rd	Bellissima	Beauty Salon	SG	10

TOTAL	Shop Frontage Length/Use Class (m)	% of Frontage/Use Class in zone
Al	36	78%
A2	-	-
A3	-	-
A4	-	-
A5	-	-
B1	-	-
D1	-	-
D2	-	-
Sui Generis	10	22%
Vacant	-	-
GRAND TOTAL	46	100%

Policy 139.TC of the Local Plan specifies a limit of 35% of the frontage length on non-Class A1 uses

% non A1 retail frontage taking into account the Use Class of the vacant units	22%
% non A1 retail frontage including vacant units regardless of their Use Class	22%



© Crown copyright and database rights (2017) Ordnance Survey (LA100019622)

Shopping Frontage Policy Chandler's Ford - Hiltingbury Road (Western End)



Neighbourhood Parade

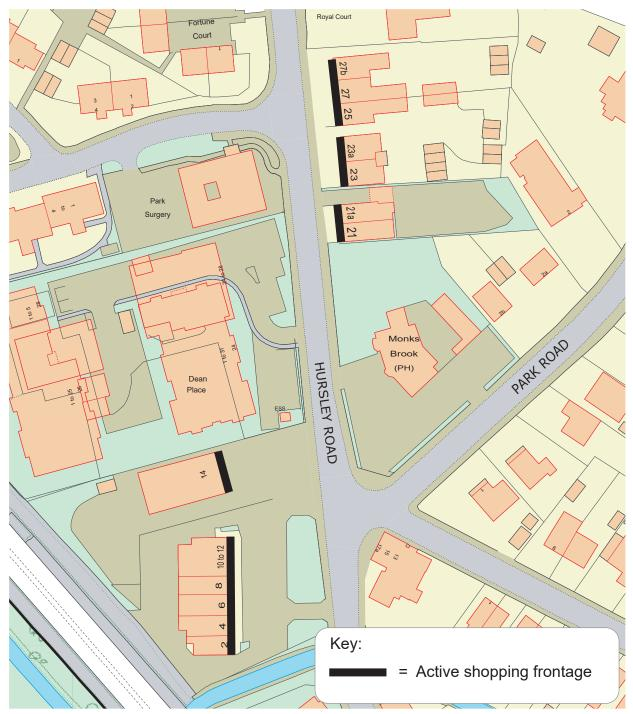
Chandler's Ford - Hursley Road

Address	Retailer	Activity	Use Class	Shopping Frontage Length (m)
2 Hursley Rd	Canton House	Take-away	A5	6
4 Hursley Rd	Adore	Take-away	A5	5
6 Hursley Rd	Hursley Cafe	Café	A3	5
8 Hursley Rd	Lakewood Beauty	Beauty Salon	SG	5
10 Hursley Rd	Elite Salon	Hairdressers	A1	5
12 Hursley Rd	Audio T	Electrical	A1	6
14 Hursley Rd	Соор	Supermarket	A1	11
21 Hursley Rd	Lloyds Pharmacy	Pharmacy	A1	5
21a Hursley Rd	The Green Room	Hairdressers	A1	8
23 Hursley Rd	SPAR	Newsagent & local store	A1	7
23a Hursley Rd	Vacant	Cycle Shop	V(A1)	7
25a Hursley Rd	Neptune Swimming Pools	Pool Equipment & Showroom	A1	7
27 Hursley Rd	Nigel Guilder Ltd	Funeral Directors	A1	6
27b Hursley Rd	Vacant	Vacant	V(A2)	6

TOTAL	Shop Frontage Length/ Use Class (m)	% of Frontage/Use Class in zone
Al	55	62%
A2		
A3	5	6%
A4		
A5	11	12%
B1		
D1		
D2		
Sui Generis	5	6%
Vacant	13	15%
GRAND TOTAL	89	100%

Policy 139.TC of the Local Plan specifies a limit of 35% of the frontage length on non-Class A1 uses

% non A1 retail frontage taking into account the Use Class of the vacant units	30%
% non A1 retail frontage including vacant units regardless of their Use Class	38%



© Crown copyright and database rights (2017) Ordnance Survey (LA100019622)

Shopping Frontage Policy Chandler's Ford - Hursley Road



Neighbourhood Parade

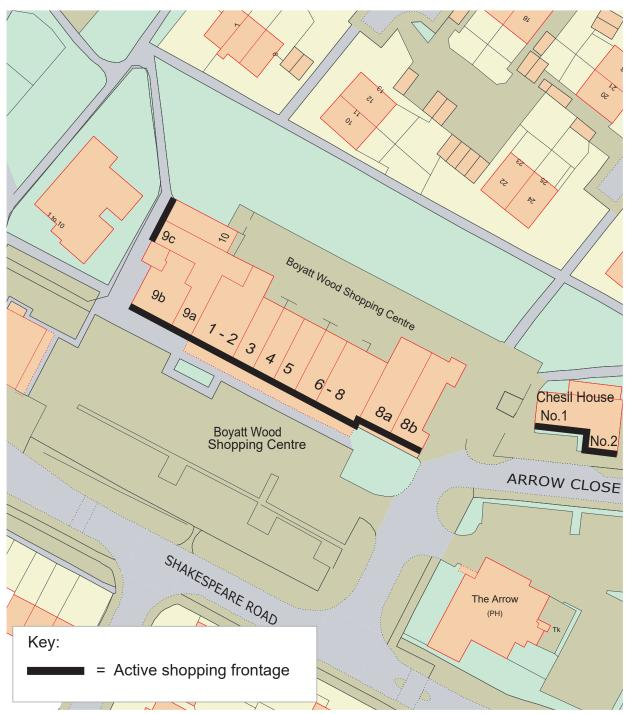
Eastleigh - Boyatt Shopping Centre / Shakespeare Road

Address	Retailer	Activity	Use Class	Shopping Frontage Length (m)
Unit 1-2	Post Office	Post Office	A1	10
Unit 3	Vacant	Cosmetic Treatments & Tattoos	V(SG)	5
Unit 4	Vacant	Off Licence	V(A1)	5
Unit 5	Quiffys Hair Dresser	Hair Dressers	A1	5
Units 6-8	Со-ор	Super Market	A1	15
Unit 8a	Eastleigh Launderette	Launderette	A1	6
Unit 8b	Matts Bakery & Coffee Corner	Café	A3	6
Unit 9a	Bet Fred	Bookmakers	SG	5
Unit 9b	My Dentist	Dentist	D1	10
Unit 9c	Start Balti House	Take Away	A5	5
Unit 10	Top Chef	Take Away	A5	5
No.1. Chesil House	Boyatt Wood Vets	Vets	D1	7
No.2. Chesil House	Matts Bakery	Bakers	A1	3

TOTAL	Shop Frontage Length/Use Class (m)	% of Frontage/Use Class in zone
Al	39	45%
A2		
A3	6	7%
A4		
A5	10	11%
B1		
D1	17	20%
D2		
Sui Generis	5	6%
Vacant	10	11%
GRAND TOTAL	87	100%

Policy 139.TC of the Local Plan specifies a limit of 35% of the frontage length on non-Class A1 uses

% non A1 retail frontage taking into account the Use Class of the vacant units	49%
% non A1 retail frontage including vacant units regardless of their Use Class	55%



© Crown copyright and database rights (2017) Ordnance Survey (LA100019622)

Shopping Frontage Policy Eastleigh - Boyatt Shopping Centre / Shakespeare Road



Local Centre

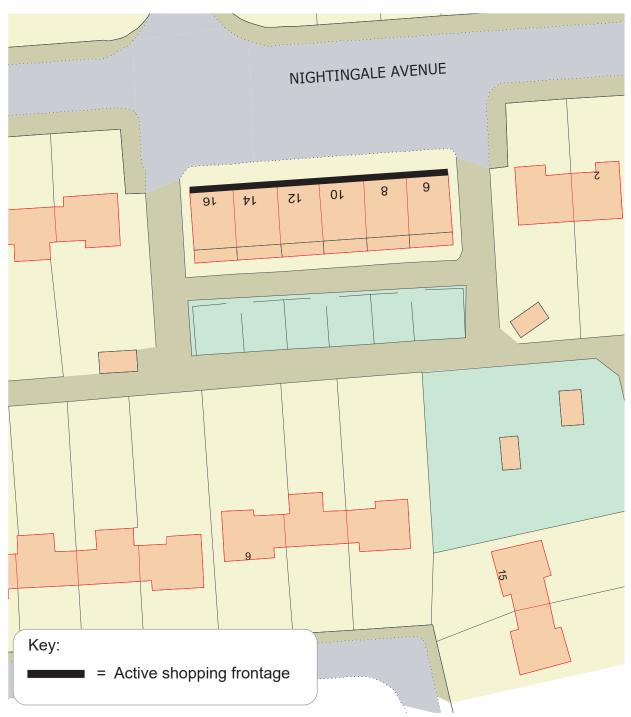
Eastleigh - Nightingale Avenue

Address	Retailer	Activity	Use Class	Shopping Frontage Length (m)
6 Nightingale Ave	Beehives Hair Studio	Hair Dressers	A1	6
8 Nightingale Ave	Vacant	Sandwich Shop	V(A1)	6
10 Nightingale Ave	Nightingale Pets	Pet Shop	A1	6
12-14 Nightingale Ave	McColls	Newsagents	A1	12
16 Nightingale Ave	Spice Kitchen	Take-away	A5	6

TOTAL	Shop Frontage Length/Use Class (m)	% of Frontage/Use Class in zone
A1	24	67%
A2	-	-
A3	-	-
A4	-	-
A5	6	17%
B1	-	-
D1	-	-
D2	-	-
Sui Generis	-	-
Vacant	6	17%
GRAND TOTAL	36	100%

Policy 139.TC of the Local Plan specifies a limit of 35% of the frontage length on non-Class A1 uses

% non A1 retail frontage taking into account the Use Class of the vacant units	17%
% non A1 retail frontage including vacant units regardless of their Use Class	33%



© Crown copyright and database rights (2017) Ordnance Survey (LA100019622)

Shopping Frontage Policy Eastleigh - Nightingale Avenue



Neighbourhood Parade

Eastleigh - Town Centre & Swan Centre - Core Zone

Address	Retailer	Activity	Use Class	Shopping Frontage Length (m)
1	Blue Butterfly Dance Studio	Dance Studios	D2	16
2a	The Entertainer	Toy Shop	A1	7
2	Eastleigh BID & Shopmobility	Office and Shopmobility	A2	8
3	Warren James	Jewellers	A1	6
4-5	Robert Dyas	Ironmongers	A1	14
6	Trespass	Outdoor Clothing	A1	7
7a	02	Mobile Communications	A1	7
8-9	Ryman	Stationers	A1	30
10-11	Boswells	Café	A3	12
12	JD	Sports Shop	A1	7
13	Vacant	Card Shop	V(A1)	7
14	EE	Communications	A1	7
15	Boots Opticans	Opticians	A1	20
16	Yours	Clothes Shop	A1	7
17	Clarks	Shoe Shop	A1	7
18	Game	Game Store	A1	10
19	Holland and Barrett	Health Food Store	A1	7
20	Clinton Cards	Card Shop	A1	22
20a (Kiosk 1)	Mobile Booth	Mobile Accessories	A1	9
21	New Look	Clothes Shop	A1	14
22	Vacant	Christmas Shop	V(A1)	14
23	Vodafone	Communications	A1	10
24	Next	Clothes Shop	A1	10
25	Caffe Nero	Coffee Shop	A3	32
26-27	Halifax	Building Society	A2	15
28	Claires Accessories	Fashion Accessories	A1	15
29	Signature Beauty	Nail/Beauty Salon	SG	10
30	Shoe Zone	Shoe Shop	A1	7
31a/b	Dorothy Perkins	Clothes Shop	A1	14
32	H. Samuel	Jewellers	A1	26
33	Bon Marche	Clothes Shop	A1	9
34	W H Smith & Post Office	Newsagent/Stationers	A1	12
35	Boots	Pharmacy	A1	17
36	Vacant	Vacant	V(A1)	7
37	Card Factory	Card Shop	A1	7
38a/b	Ernest Jones	Jewellers	A1	22
38c	David Mellor and Sons	Jewellers	A1	7
38c	David Mellor and Sons	Jewellers	A1	7

Eastleigh - Town Centre & Swan Centre - Core Zone

Address	Floorspace Net (ft ²)	Floorspace Net (m²)	Floorspace Gross (ft ²)	Floorspace Gross (m ²)	VOA Ref no.
1	2,439	227	4,271	397	700177612470
2a	1,943	181	2,953	274	700177610446
2	1,394	130	2,311	215	700132350020
3	1,767	164	3,240	301	700177612433
4-5	4,734	440	8,729	811	700177612447
6	2,036	189	3,407	316	700177612498
7a	1,348	125	1,348	125	700177612597
8-9	2,517	234	4,824	448	700177619471
10-11	2,547	237	5,123	476	700177612575
12	1,351	126	2,831	263	700177612457
13	1,407	131	2,796	260	700177612456
14	1,238	115	2,090	194	700177612434
15	939	87	1,197	111	700177612464
17	1,776	165	2,780	258	700177612561
17	1,776	165	2,780	258	700177612561
18	1,682	156	1,682	156	700177612478
19	1,459	136	1,459	136	700177612429
20	2,451	228	2,451	228	700177612495
20a (Kiosk 1)	214	20	214	20	700177611111
21	3,053	284	5,224	485	700177612590
22	3,673	341	6,155	572	700177612445
23	1,657	154	2,681	249	700177612427
24	2,596	241	3,248	302	700177612469
25	1,478	137	3,142	292	700177612436
26-27	2,192	204	3,190	296	700177612662
28	586	54	1,413	131	700177612482
29	920	86	1,304	121	700177612483
30	1,391	129	2,299	214	700177612484
31a/b	2,787	259	4,889	454	700177612968
32	1,436	133	2,190	203	700177612432
33	3,040	282	5,226	485	700177610002
34	3,614	336	5,218	485	700177612487
35	5,576	518	7,901	734	700177616627
36	2,268	211	3,359	312	700177612466
37	2,291	213	3,457	321	700177612468
38a/b	1,046	97	1,046	97	700177612431
38c	508	47	508	47	700177612450
38c	508	47	508	47	700177612450

Eastleigh - Town Centre & Swan Centre - Core Zone (Cont.)

38d/e	Vacant	Vacant	V(A1)	20
Tesco	Tesco	Food Shop	A1	50
MSU1	McDonalds	Fast Food Restaurant	A3	41
MSU2(a)	Argos	Catalogue Shop	A1	28
MSU3	TK MAXX	Discount Clothing	A1	16
MSU4*	Poundland	Discount Retail	A1	37
New Retail Unit	H & M	Clothes Shop	A1	24
Octagon	Costa Coffee	Coffee Shop	A3	44
* VOA list MSU4 as MSU2				

TOTAL	Shop Frontage Length/Use Class (m)	% of Frontage/Use Class in zone
A1	500	69%
A2	23	3%
A3	129	18%
A4		
A5		
B1		
D1		
D2	16	2%
Sui Generis	10	1%
Vacant	48	7%
GRAND TOTAL	726	100%

Policy 136.TC of the Local Plan specifies changes of use or a redevelopment involving the loss of A1 retail floorspace will not be permitted

% non A1 retail frontage taking into account the Use Class of the vacant units	25%
% non A1 retail frontage including vacant units regardless of their Use Class	31%

Eastleigh - Town Centre & Swan Centre - Core Zone (Cont.)					
38d/e	869	81	869	81	700177612430
Tesco	34,336	3,190	43,955	4084	700132352194
MSU1	3,416	317	5,558	516	700177612462
MSU2(a)	5,062	470	11,054	1027	700177610452
MSU3	24,940	2,317	24,940	2317	700177612510
MSU4	4,238	394	5,274	490	700177612593
Food Court	6,640	617	7,141	663	700186492459
0.1					

Octagon



© Crown copyright and database rights (2017) Ordnance Survey (LA100019622)

Shopping Frontage Policy Eastleigh Town Centre & Swan Centre -**Core Zone Shopping Frontage**



Town Centre - Core

Eastleigh - Town Centre - Primary Zone

Address	Retailer	Activity	Use Class	Shopping Frontage Length (m)
2d High Street	Vacant	Vacant	V(A1)	5
28-30 High Street	Iceland	Frozen Food	A1	17
32-34 High Street	Nation Wide	Building Society	A2	9
36-40 High Street	The Station	Pub	A4	11
42 High Street	Roosters Piri Piri	Restraunt/Takeaway	A3	8
44-48 High Street	Pam Purred Pets	Pet Shop	A1	16
1 Market Street	Family Shopper	Newsagents	A1	19
1a Market Street	Superdrug	Chemist	A1	16
3 Market Street	Life	Charity Shop	A1	5
5 Market Street	Bassett Watches and Clocks	Clock Shop	A1	5
7-9 Market Street	Burton	Clothes Shop	A1	9
11 Market Street	Carphone Warehouse	Communication	A1	5
13 Market Street	Enfield's	Estate Agents	A2	5
15-17 Market St.	Millets	Clothes Shop	A1	10
19 Market Street	Connells	Estate Agents	A2	5
21 Market Street	Shaw Trust	Charity Shop	A1	5
23 Market Street	Debra	Charity	A1	6
25 Market Street	Vision Express	Opticians	A1	5
27-29 Market St.	Costa	Coffee shop, Cafe	A3	13
31 Market Street	Vacant	Bakery	V(A1)	5
33 Market Street	Roebridge Farm Shop	Green Grocers	A1	5
35-37 Market St.	Specsavers	Opticians	A1	9
39 Market Street	Goadsby	Estate Agents	A2	5
41/41a Market St.	Edinburgh Woollen Mill	Clothes Shop	A1	9
43-45 Market St.	Discount S/H Jewellery	H&T Pawn Brokers	SG	8
47-49 Market St.	3 Store	Communication	A1	8
51-53 Market St.	Subway	Sandwich Bar	A3	8
55-57 Market St.	Pondon Home interiors	Shop Soft furnishings	A1	8
59 Market Street	Hays Travel	Travel Agents	A1	5
38 Market Street	Coffee #1	Coffee shop, Cafe	A3	13
40 Market Street	Istanbul Grill	Take Away	A5	5
42 Market Street	Anglo Vapour	E-cigarettes shop	A1	5
44 Market Street	Fox & Sons	Estate Agents	A2	6
44a Market Street	The Barbers	Hair Dresser	A1	5
44b Market Street	Phone Junction	Phone Accessories	A1	5
1 Regal Buildings	Vacant	Vacant	V(A1)	11
2 Regal Buildings	Vacant	Vacant	V(SG)	7
46 Market Street	Johnson the Cleaners	Dry Cleaners	A1	8
48 Market Street	Clic Sargent	Charity Shop	A1	5
	5	, ,		

48 Town Centres, Local Centres & Shopping Parades - Details of Occupancy

Eastleigh - Town Centre - Primary Zone (cont.)

Eastreight	iowii centre	, i i i i i i i i i i i i i i i i i i i	20110 (00		
Address	Floorspace Net (ft ²)	Floorspace Net (m²)	Floorspace Gross (ft²)	Floorspace Gross (m ²)	VOA Ref no.
2d High Street	555	52	3,359	312	700140750786
28-30 High Street	8,113	754	12,971	1205	700140750818
32-34 High Street	2,220	206	4,327	402	700140750812
36-40 High Street					700140751821
42 High Street	1,810	168	1,920	178	700140750823
44-48 High Street	2,489	231	4,073	378	700140750848
1 Market Street	1,766	164	2,186	203	700150951258
1a Market Street	3,815	354	6,090	566	700150951257
3 Market Street	529	49	970	90	700150951266
5 Market Street	461	43	994	92	700150951267
7-9 Market Street	2,602	242	2,602	242	700150951268
11 Market Street	706	66	1,040	97	700150952415
13 Market Street	869	81	869	81	700150952416
15-17 Market St.	2,130	198	2,846	264	700150951272
19 Market Street	1,051	98	1,628	151	700150951275
21 Market Street	802	75	802	75	700150951276
23 Market Street	1,232	115	1,649	153	700150951277
25 Market Street	898	83	1,138	106	700150951278
27-29 Market St.	2,315	215	2,315	215	700150959990
31 Market Street	975	91	1,047	97	700150951283
33 Market Street	791	73	791	73	700150951284
35-37 Market St.	1,993	185	3,487	324	700150958512
39 Market Street	450	42	1,095	102	700150950390
41/41a Market St.	2,559	238	2,559	238	700150950077
43-45 Market St.	748	70	1,209	112	700150952417
47-49 Market St.	2,329	216	3,019	281	700150951299
51-53 Market St.	690	64	2,125	197	700150951302
55-57 Market St.	2,082	193	2,746	255	700150951304
59 Market Street	995	92	1,314	122	700150951307
38 Market Street	570	53	703	65	700150951287
40 Market Street	464	43	718	67	700150951288
42 Market Street	487	45	780	73	700140750823
44 Market Street	494	46	633	59	700150951291
44a Market Street	727	68	794	74	700150951292
44b Market Street	371	35	1,049	98	700150951212
2 Regal Buildings	4,647	432	4,702	437	700150951296
1 Regal Buildings			9,304	864	700150951399
46 Market Street	662	62	1,618	150	700150959297
48 Market Street	1,398	130	1,398	130	700150951300

Eastleigh - Town Centre - Primary Zone (Cont.)

Address	Retailer	Activity	Use Class	Shopping Frontage Length (m)
50 Market Street	Smith's Butchers	Butchers	A1	5
52 Market Street	Sailor's Society	Charity Shop	A1	5
54 Market Street	Celly's Hairstyle International	Hair Dresser	A1	5
56 Market Street	Hospice Shop	Oakhaven Trust Charity Shop	A1	6
58 Market Street	Santander	Building Society	A2	6
60 Market Street	Peacocks	Clothes Shop	A1	12
62 Market Street	Go Mobile	Mobile Phone Shop	A2	6
64 Market Street	A. H Rogers	Funeral Directors	A1	6
66 Market Street	Timpson	Key Cutting and Shoe Repaired	A1	5
68 Market Street	The Carpet Shop	Carpet Shop	A1	3
70-72 Market St.	Savers	Chemist	A1	9
74 Market Street	Naomi House	Clothes Shop	A1	5
76 Market Street	Studio 7	Tanning & Beauty	SG	5
78 Market Street	TUI	Travel Agents	A1	5
80 Market Street	The Works	Discount retail	A1	8
82 Market Street	Entertainment Exchange	Computer Games	A1	6
84 Market Street	Cosy	Café	A3	6
86 Market Street	Phone Gadgets 4U	Phone Accessories	A1	5
88 Market Street	I love Vapes	E-cigarettes Shop	A1	6
90 Market Street	BH Nails & Beauty	Nails and Beauty	SG	5
92 Market Street	Admiral Casino	Amusement Arcades	SG	5
94 Market Street	Greggs	Sandwiches	A1	5
96 Market Street	O'Briens Café	Cafe	A3	16
96A Market Street	Candy Room	Sweet shop	A1	5
96B Market Street	Herb Magic	Acupuncture herbal remedies	A1	7
9 Leigh Road	Coffee #1	Coffee shop, Cafe	A3	11
11 Leigh Road	Boots the Pharmacy	Chemist	A1	18
13 Leigh Road	Excellent Cut	Barbers Shop	A1	6
15 Leigh Road	EMMAUS Hampshire	Charity shop	A1	6
17 Leigh Road	Coral	Betting Shop	A2	9
19-23 Leigh Road	Pound Land	Discount retail	A1	17
25 Leigh Road	Cash Converters	Pawn Brokers	SG	6
27-29 Leigh Road	Poppins Café	Café	A3	10
31 Leigh Road	Skoolkit	School Clothes	A1	5
33 Leigh Road	Mega Bet	Betting Shop	A2	7
37 Leigh Road	AGE UK	Charity Shop	A1	7
39 Leigh Road	Dominos Pizza*	Take Away	A3	13
Leigh Road	Sainsbury	Supermarket	A1	89
* incornorating 2a/2h				

* incorporating 2a/2b & 2c High Street

Eastleigh - Town Centre - Primary Zone (Cont.)

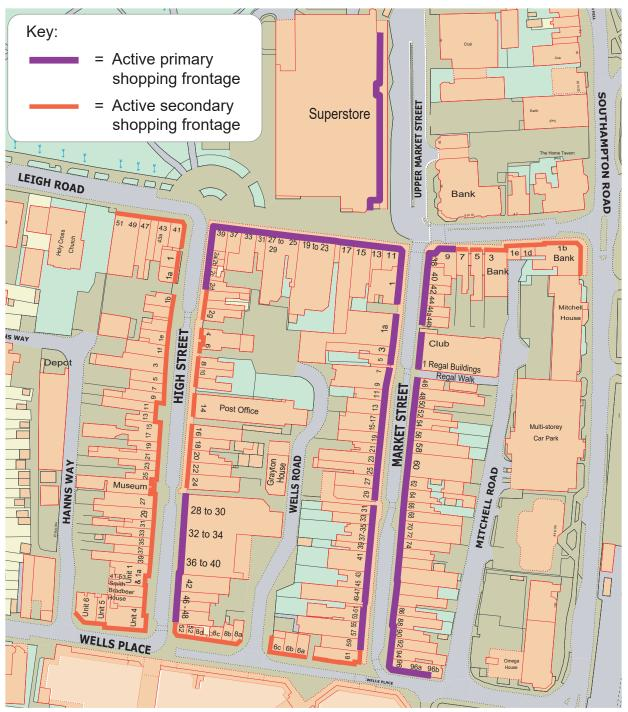
Address	Floorspace Net (ft²)	Floorspace Net (m²)	Floorspace Gross (ft ²)	Floorspace Gross (m ²)	VOA Ref no.
50 Market Street	264	25	820	76	700150951301
52 Market Street	1,110	103	1,110	103	700150951303
54 Market Street	882	82	1,527	142	700150959540
56 Market Street	1,124	104	1,372	127	700150951305
58 Market Street	1,426	133	2,646	246	700150959306
60 Market Street	3,385	315	6,776	630	700150951308
62 Market Street	559	52	957	89	700150952424
64 Market Street	939	87	2,271	211	700150950164
66 Market Street	417	39	915	85	700150950660
68 Market Street	964	90	1,503	140	700150951915
70-72 Market St.	1,914	178	2,930	272	700150951315
74 Market Street	914	85	1,227	114	700150951316
76 Market Street	418	39	490	46	700150951317
78 Market Street	529	49	1,163	108	700150950780
80 Market Street	1,924	179	3,372	313	700150951318
82 Market Street	1,048	97	1,718	160	700150950820
84 Market Street	794	74	1,018	95	700150951319
86 Market Street	610	57	687	64	700150951320
88 Market Street	794	74	1,018	95	700150951319
90 Market Street	666	62	727	68	700150951322
92 Market Street	1,059	98	1,427	133	700150951323
94 Market Street	801	74	1,473	137	700150951324
96 Market Street	685	64	700	65	700150951391
96A Market Street	357	33	382	36	700150951392
96B Market Street	282	26	628	58	700150950964
9 Leigh Road	893	83	1,437	134	700147601116
11 Leigh Road	987	92	1,030	96	700147601117
13 Leigh Road	621	58	621	58	700147601118
17 Leigh Road	1,822	169	2,836	264	700147601119
15 Leigh Road	809	75	1,668	155	700147602406
19-23 Leigh Road	7,217	671	14,807	1376	700147601121
25 Leigh Road	970	90	1,473	137	700147600250
27-29 Leigh Road	2,120	197	2,484	231	700147602729
31 Leigh Road	432	40	1,187	110	700147609125
33 Leigh Road	1,320	123	2,400	223	700147601127
37 Leigh Road	1,428	133	2,011	187	700147601128
39 Leigh Road	1,619	150	1,789	166	700147601131
Leigh Road	30,112	2798	36,597	3400	700150952119

Eastleigh - Town Centre - Primary Zone (Cont.)

TOTAL	Shop Frontage Length/Use Class (m)	% of Frontage/Use Class in zone
A1	441	66%
A2	36	5%
A3	94	14%
A4	11	2%
A5	5	1%
B1		
D1		
D2		
Sui Generis	45	7%
Vacant	39	6%
GRAND TOTAL	671	100%

Policy 137.TC of the Local Plan specifies a limit of 20% of the frontage length on non-Class A1 uses

% non A1 retail frontage taking into account the Use Class of the vacant units	30%
% non A1 retail frontage including vacant units regardless of their Use Class	34%



© Crown copyright and database rights (2017) Ordnance Survey (LA100019622)

Shopping Frontage Policy Eastleigh Town Centre - Primary & Secondary Shopping Frontages

Town Centre - Primary & Secondary



Eastleigh - Town Centre - Secondary Zone

Address	Retailer	Activity	Use Class	Shopping Frontage Length (m)
1 High Street	The Great Mogul	Restaurant	A3	12
1a High Street	Matt's	Barbers	A1	8
1b High Street	SAMI SWOI	Food Shop	A1	6
1c High Street	Papa Johns	Pizza Take-away	A3	7
1d High Street	Vacant	Letting Agent	V(A2)	6
1e High Street	Charlie Girls and Dee Gee's	Hairdressers	A1	6
1f High Street	LA Fenice	Restaurant	A3	6
3 High Street	The Chalet	Bar	A4	8
5 High Street	Kathy's Kitchen	Café	A3	5
7 High Street	AC Models	Model Shop	A1	5
9 High Street	AC Models	Model Shop	A1	5
11 High Street	British Heart Foundation	Charity Shop	A1	5
13 High Street	RJS International Food	Newsagents	A1	5
15 High Street	We Save The Children	Charity Shop	A1	5
17 High Street	Vacant	Estate Agents	V(A2)	3
19 High Street	Istanbul Turkish Barbers	Barbers	A1	4
21 High Street	Hays Travel	Travel Agents	A1	5
23 High Street	RAW	Hairdressers	A1	5
25 High Street	Artisan	Coffee House and Bar	A3	5
Museum	Eastleigh Museum	Museum	D1	7
27 High Street	Cry Charity Shop	Charity Shop	A1	5
29 High Street	Bright House	Electrical Rental	A1	5
31 High Street	Bet Fred	Bookmakers	A2	4
33 High Street	Clique	Hairdressers	A1	4
35 High Street	The Flower Shop	Florist	A1	4
37 High Street	Quick Fry Kings Chef	Take-away	A5	4
39 High Street	Saffron	Restaurant	A3	4
41-53 High Street Smith, Brabeer House - Unit 1	Inclusion Recovery Centre	NHS Clinic	D1	8
41-53 High Street, Smith Brabeer House - Unit 2	A-Plan Insurance	Insurance Brokers	A1	5
41-53 High Street, Smith Brabeer House - Unit 3	A-Plan Insurance	Insurance Brokers	A1	5
41-53 High Street, Smith Brabeer House - Unit 4	A-Plan Insurance	Insurance Brokers	A2	27
2e High Street	Yummy Yummy	Take-away	A5	5
2f High Street	Monett	Take-away	A5	5
2g High Street	Treats	Ice Cream Parlour/Café	A3	6

Eastleigh - Town Centre - Secondary Zone (Cont.)

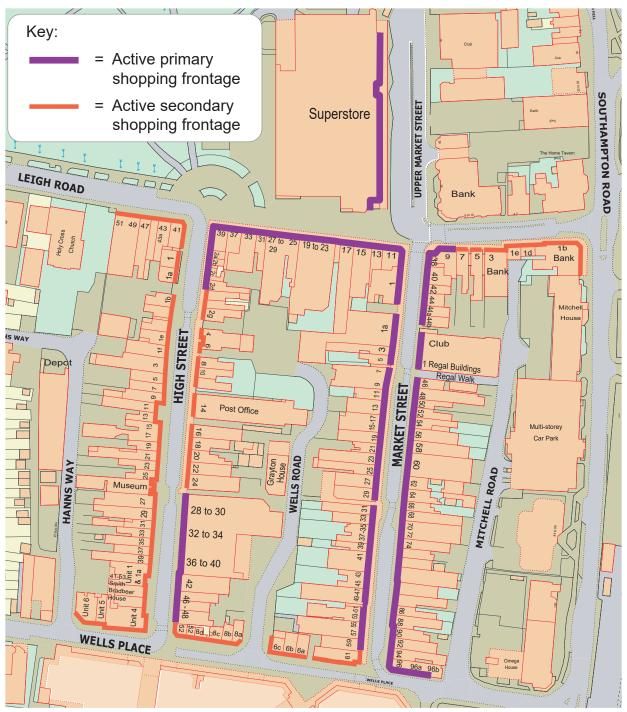
U				
4 High Street	David Evans	Estate Agents	A2	6
6 High Street	Stanford	Estate Agents	A2	8
8 High Street	Beals	Estate Agents	A2	5
10 High Street	Co-op Funeral	Funeral Directors	A1	5
12 High Street	Leaders	Estate Agents	A2	5
14 High Street	Vacant	Vacant	V(A1)	12
16 High Street	Ladbrokes	Bookmakers	SG	5
18-20 High Street	The Spitfire	Pub	A4	12
22 High Street	Vacant	Sewing Shop	V(A1)	6
24 High Street	The Salvation Army	Charity Shop	A1	7
52 High Street	Tesoro	Café	A3	15
61, Market Street	Cards Direct	Gifts and Cards	A1	28
Unit 6a Wells Place	Vacant	Mobility	V(A1)	5
Unit 6b Wells Place	Alton Sports	Sports Equipment	A1	6
Unit 6c Wells Place	Slice Hair	Hairdressers	A1	12
Unit 8a Wells Place	Shop Equality	Fair Trade Shop	A1	9
Unit 8b Wells Place	The Style Room	Hairdressers	A1	5
Unit 8c Wells Place	Blossom Nails	Nail Salon	SG	6
Unit 8d Wells Place	Rick's Barber	Hairdressers	A1	6
Wells Place, Smith Bradbeer House - Unit 5	Eastleigh Basics Bank	Charity Food Bank	A1	5
Wells Place, Smith Brackeer House - Unit 6	Pizza Hut	Take-away	A5	13
1b Leigh Road	NatWest	Bank	A2	28
1d Leigh Road	Choices	Sandwiches	A1	7
1e Leigh Road	Ink Planet	Cartridge Supplies	A1	7
1-3 Leigh Road	HSBC	Bank	A2	11
5 Leigh Road	Consol Tanning Studio	Tanning Studio	SG	6
7 Leigh Road	Edwards for men	Barbers	A1	7
41-43 Leigh Road	Kentucky Fried Chicken KFC	Restaurant/Take-away	A3	25
45 Leigh Road	Leigh Road Mini Market	Off Licence	A1	3
47 Leigh Road	Peking Phoenix	Restaurant	A3	6
49-51 Leigh Road	Steak and Spice	Restaurant	A3	6
				496

Eastleigh - Town Centre - Secondary Zone (Cont.)

TOTAL	Shop Frontage Length/Use Class (m)	% of Frontage/Use Class in zone
A1	194	39%
A2	94	19%
A3	97	20%
A4	20	4%
A5	27	5%
B1		
D1	15	3%
D2		
Sui Generis	17	3%
Vacant	32	6%
GRAND TOTAL	496	100%

Policy 138.TC of the Local Plan permits the change to A2, A3 or club, leisure or cultural uses. A proposal for an A5 use should also comply with policy 142.TC

% non A1 retail frontage taking into account the Use Class of the vacant units	56%
% non A1 retail frontage including vacant units regardless of their Use Class	61%



© Crown copyright and database rights (2017) Ordnance Survey (LA100019622)

Shopping Frontage Policy Eastleigh Town Centre - Primary & Secondary Shopping Frontages

Town Centre - Primary & Secondary



Fair Oak - Sandy Lane / Latham Road

Address	Retailer	Activity	Use Class	Shopping Frontage Length (m)
50 Sandy Lane	Со-ор	Convenience Store	A1	25
52 Sandy Lane	Sonny's Fish and Chips	Take-away	A5	6
54 Sandy Lane	Sandy News	Newsagents	A1	6
56 Sandy Lane	M. Johnson Funeral Directors	Funeral Directors	A1	6
1 Latham Rd	Vacant	Vacant	V(A1)	6
3 Latham Rd	Envy	Hairdressers and Beauty Salon	A1	6
5 Latham Rd	Must Have	Take-away	A5	6
7 Latham Rd	RubyTakeaway	Take-away	A5	6

TOTAL	Shop Frontage Length/Use Class (m)	% of Frontage/Use Class in zone
A1	43	64%
A2	-	-
A3	-	-
A4	-	-
A5	18	27%
B1	-	-
D1	-	-
D2	-	-
Sui Generis	-	-
Vacant	6	9%
GRAND TOTAL	67	100%

Policy 139.TC of the Local Plan specifies a limit of 35% of the frontage length on non-Class A1 uses

% non A1 retail frontage taking into account the Use Class of the vacant units	27%
% non A1 retail frontage including vacant units regardless of their Use Class	36%



© Crown copyright and database rights (2017) Ordnance Survey (LA100019622)

Shopping Frontage Policy Fair Oak - Sandy Lane / Latham Road



Neighbourhood Parade

Fair Oak - Village Centre

20 Summerlands RdGrande WinesOff LicenceA1722 Summerlands RdBeggers Roost Saddlery and country storePet Supplies & Country ClothingA11631-33 Summerlands RdOne StopConvenience Store/Post OfficeA12135 Summerlands RdFair Oak Village PharmacyPharmacyA1737 Summerlands RdFair Oak Village PharmacyPharmacyA1739 Summerlands RdLotus HouseTake-awayA5339a Summerlands RdJack the ClipperBarbersA1441 Summerlands RdRevitaliseCharity ShopA171 Campbell WayFair Oak Dental PracticeDentistD153-5 Campbell WayLash, Brow & Beauty LoungeNail & Beauty ParlourSG3435 Fair Oak RdLaura's Dog GroomingDog Grooming PalourSG3435 Fair Oak RdSalegla Solutions LdSolictorsA16443 Fair Oak RdSalegla Solutions LdSolictorsA16443 Fair Oak RdMane EventHair and Beauty SalonA16443 Fair Oak RdMane EventHair and Beauty SalonA16455 Fair Oak RdMane EventHair and Beauty SalonA16455 Fair Oak RdMane EventHair and Beauty SalonA16455 Fair Oak RdMane EventHair desersA14451 Fair Oak RdMane EventHair desersA16455 Fair Oak	Address	Retailer	Activity	Use Class	Shopping Frontage Length (m)
22 Summerlands Rdand country storeClothingAl1631-33 Summerlands RdOne StopConvenience Store/Post OfficeAl2135 Summerlands RdFair Oak Village PharmacyPharmacyAl737 Summerlands RdFair Oak Village PharmacyPharmacyAl739 Summerlands RdLotus HouseTake-awayAS339a Summerlands RdJack the ClipperBarbersAl441 Summerlands RdRevitaliseCharity ShopAl71 Campbell WayFair Oak Dental PracticeDentistD153-5 Campbell WayLabr, Brow & Beauty 	20 Summerlands Rd	Grande Wines	Off Licence	A1	7
31-33 Summerlands RdOne StopOfficeA12135 Summerlands RdFair Oak Village PharmacyPharmacyA1737 Summerlands RdFair Oak Village PharmacyPharmacyA1739 Summerlands RdLotus HouseTake-awayA5339a Summerlands RdJack the ClipperBarbersA1441 Summerlands RdRevitaliseCharity ShopA171 Campbell WayFair Oak Dental PracticeDentistD153-5 Campbell WayLash, Brow & Beauty LoungeNail & Beauty ParlourSG335 Fair Oak RdLaura's Dog GroomingDog Grooming PalourSG3435a Fair Oak RdLaura's Dog GroomingDog Grooming PalourSG3443 Fair Oak RdSailfish Nautilus LimitedOfficeB184445 Fair Oak RdJoss Legal Solutions LtdSolicitorsA15445 Fair Oak RdMane EventHair and Beauty SalonA16453 Fair Oak RdMane EventHairdressersA14457 Fair Oak RdMouseEstate AgentsA24457 Fair Oak RdButcher's BlockButchersA14457 Fair Oak RdHeir RoomHairdressersA14457 Fair Oak RdHouseA144457 Fair Oak RdHouseA144457 Fair Oak RdButcher's BlockButchersA24455 Fair Oak RdHouseA1 <td>22 Summerlands Rd</td> <td></td> <td> ,</td> <td>A1</td> <td>16</td>	22 Summerlands Rd		,	A1	16
35 Summerlands RdPharmacyA1737 Summerlands RdFair Oak Village PharmacyPharmacyA1739 Summerlands RdLotus HouseTake-awayA5339a Summerlands RdJack the ClipperBarbersA1441 Summerlands RdRevitaliseCharity ShopA171 Campbell WayFair Oak Dental PracticeDentistD153-5 Campbell WayLash, Brow & Beauty LoungeNail & Beauty ParlourSG3435a Fair Oak RdLaura's Dog GroomingDog Grooming PalourSG3435b Fair Oak RdFair Oak FisheriesTake-awayA54441 Fair Oak RdVacantTake-awayV(A5)8443 Fair Oak RdJoss Legal Solutions LtdSolicitorsA15443 Fair Oak RdSalfish Nautilus LimitedOfficeB18445 Fair Oak RdMane EventHair and Beauty SalonA16453 Fair Oak RdMane EventHair and Beauty SalonA16453 Fair Oak RdMylite and GuardEstate AgentsA24457 Fair Oak RdMylite and GuardEstate AgentsA14457 Fair Oak RdHuer's BlockButcher'sA14457 Fair Oak RdHouseFloristA25455 Fair Oak RdHoers by JoanneFloristA25455 Fair Oak RdHousePublic HouseA14463 Fair Oak RdHouse by JoanneFloris	31-33 Summerlands Rd	One Stop		A1	21
37 Summerlands RdPharmacyPharmacyA1739 Summerlands RdLotus HouseTake-awayA5339a Summerlands RdJack the ClipperBarbersA1441 Summerlands RdRevitaliseCharity ShopA171 Campbell WayFair Oak Dental PracticeDentistD153-5 Campbell WayLash, Brow & Beauty LoungeNail & Beauty ParlourSG3435a Fair Oak RdLaura's Dog GroomingDog Grooming PalourSG3435b Fair Oak RdLaura's Dog GroomingDog Grooming PalourSG4441 Fair Oak RdVacantTake-awayV(A5)8443 Fair Oak RdJoss Legal Solutions LtdSolicitorsA15445 Fair Oak RdMane EventHair and Beauty SalonA16455 Fair Oak RdMane EventHair and Beauty SalonA16455 Fair Oak RdApril ScottHaidressersA14457 Fair Oak RdWhite and GuardEstate AgentsA24451 Fair Oak RdButcher's BlockButchersA14455 Fair Oak RdHowraniRestaurantA311456 Fair Oak RdFlowers by JoanneFloristA25465 Fair Oak RdFlowers by JoanneFloristA25465 Fair Oak RdFlowers by JoanneFloristA311492 Fair Oak RdFair Oak Curry HouseTake-awayA56490 Fair Oak RdFair Oa	35 Summerlands Rd	0	Pharmacy	A1	7
39a Summerlands RdJack the ClipperBarbersA1441 Summerlands RdRevitaliseCharity ShopA171 Campbell WayFair Oak Dental PracticeDentistD153-5 Campbell WayLash, Brow & Beauty LoungeNail & Beauty ParlourSG3435a Fair Oak RdLaura's Dog GroomingDog Grooming PalourSG3435b Fair Oak RdFair Oak FisheriesTake-awayA54441 Fair Oak RdVacantTake-awayV(A5)8443 Fair Oak RdSailfish Nautilus LimitedOfficeB18445 Fair Oak RdJoss Legal Solutions LtdSolicitorsA16451 Fair Oak RdMane EventHair and Beauty SalonA16453 Fair Oak RdApril ScottHaird ressersA14457 Fair Oak RdApril ScottHairdressersA14457 Fair Oak RdThe Pink RoomHair & BeautyA14451 Fair Oak RdHouseA144457 Fair Oak RdApril ScottButcher'sA14463 Fair Oak RdFlowers by JoanneFloristA25465 Fair Oak RdFlowers by JoanneFloristA25465 Fair Oak RdFair Oak Curry HouseTake-awayA56Unit 1 Botley RdThe Old George Public HousePublic HouseA433490 Fair Oak RdFair Oak Curry HouseTake-awayA56Unit 1 Botley RdT	37 Summerlands Rd	•	Pharmacy	A1	7
41 Summerlands RdRevitaliseCharity ShopA171 Campbell WayFair Oak Dental PracticeDentistD153-5 Campbell WayLash, Brow & Beauty LoungeNail & Beauty ParlourSG5435a Fair Oak RdLaura's Dog GroomingDog Grooming PalourSG3435b Fair Oak RdLaura's Dog GroomingDog Grooming PalourSG3435b Fair Oak RdFair Oak FisheriesTake-awayA54441 Fair Oak RdVacantTake-awayV(A5)8443 Fair Oak RdSallfish Nautilus LimitedOfficeB18445 Fair Oak RdJoss Legal Solutions LtdSolicitorsA16451 Fair Oak RdMane EventHair and Beauty SalonA16453 Fair Oak RdApril ScottHairdressersA14455 Fair Oak RdApril ScottHairdressersA14455 Fair Oak RdMuhte and GuardEstate AgentsA24459 Fair Oak RdHouseButcher's Allor44461 Fair Oak RdFlowers by JoanneFloristA25465 Fair Oak RdFlowers by JoanneFloristA311492 Fair Oak RdFair Oak Curry HouseTake-awayA56Unit 1 Botley RdFair Oak Curry HouseTake-awayA56Unit 1 Botley RdThe Barbers at Number 1BarbersSG12	39 Summerlands Rd	Lotus House	Take-away	A5	3
1 Campbell WayFair Oak Dental PracticeDentistD153-5 Campbell WayLash, Brow & Beauty LoungeNail & Beauty ParlourSG5435a Fair Oak RdLaura's Dog GroomingDog Grooming PalourSG3435b Fair Oak RdFair Oak FisheriesTake-awayA54441 Fair Oak RdVacantTake-awayV(A5)8443 Fair Oak RdSailfish Nautilus LimitedOfficeB18445 Fair Oak RdJoss Legal Solutions LtdSolicitorsA15449 Fair Oak RdMane EventHair and Beauty SalonA16453 Fair Oak RdMane EventHair and Beauty SalonA16453 Fair Oak RdApril ScottHairdressersA14455 Fair Oak RdMhte and GuardEstate AgentsA24459 Fair Oak RdButcher's BlockButchersA14451 Fair Oak RdFlowers by JoanneFloristA24455 Fair Oak RdFlowers by JoanneFloristA25465 Fair Oak RdFlowers by JoanneFloristA25465 Fair Oak RdFlowers by JoanneFloristA311492 Fair Oak RdFair Oak Curry HouseTake-awayA56Unit 1 Botley RdThe Barbers at Number 1BarbersA16Unit 2-3 Botley RdCoralBookmakersSG12	39a Summerlands Rd	Jack the Clipper	Barbers	A1	4
3-5 Campbell WayLash, Brow & Beauty LoungeNail & Beauty ParlourSG5435a Fair Oak RdLaura's Dog GroomingDog Grooming PalourSG3435b Fair Oak RdFair Oak FisheriesTake-awayA54441 Fair Oak RdVacantTake-awayV(A5)8443 Fair Oak RdSailfish Nautilus LimitedOfficeB18445 Fair Oak RdJoss Legal Solutions LtdSolicitorsA15449 Fair Oak RdMane EventHair and Beauty SalonA16453 Fair Oak RdMane EventHair and Beauty SalonA16453 Fair Oak RdApril ScottHairdressersA14455 Fair Oak RdWhite and GuardEstate AgentsA24456 Fair Oak RdButcher's BlockButchersA14456 Fair Oak RdFlowers by JoanneFloristA25465 Fair Oak RdFlowers by JoanneFloristA311492 Fair Oak RdFair Oak Curry HouseTake-awayA56Unit 1 Botley RdThe Barbers at Number 1BarbersS612	41 Summerlands Rd	Revitalise	Charity Shop	A1	7
3-5 Campbeli WayLoungeNai & Beauty ParlourSGS435a Fair Oak RdLaura's Dog GroomingDog Grooming PalourSG3435b Fair Oak RdFair Oak FisheriesTake-awayA54441 Fair Oak RdVacantTake-awayV(A5)8443 Fair Oak RdSailfish Nautilus LimitedOfficeB18445 Fair Oak RdJoss Legal Solutions LtdSolicitorsA15449 Fair Oak RdMane EventHair and Beauty SalonA16453 Fair Oak RdMane EventHair and Beauty SalonA16453 Fair Oak RdApril ScottHairdressersA14455 Fair Oak RdWhite and GuardEstate AgentsA24455 Fair Oak RdButcher's BlockButchersA14453 Fair Oak RdFlowers by JoanneFloristA25465 Fair Oak RdFlowers by JoanneFloristA311492 Fair Oak RdThe Old George Public HousePublic HouseA433490 Fair Oak RdFair Oak Curry HouseTake-awayA56Unit 1 Botley RdThe Barbers at Number 1BarbersA16	1 Campbell Way	Fair Oak Dental Practice	Dentist	D1	5
435b Fair Oak RdFair Oak FisheriesTake-awayA54441 Fair Oak RdVacantTake-awayV(A5)8443 Fair Oak RdSailfish Nautilus LimitedOfficeB18445 Fair Oak RdJoss Legal Solutions LtdSolicitorsA15449 Fair Oak RdJoss Legal Solutions LtdSolicitorsA16451 Fair Oak RdMane EventHair and Beauty SalonA16453 Fair Oak RdMane EventHair and Beauty SalonA16453 Fair Oak RdApril ScottHairdressersA14457 Fair Oak RdWhite and GuardEstate AgentsA24459 Fair Oak RdThe Pink RoomHair & BeautyA14451 Fair Oak RdFlowers by JoanneFloristA25465 Fair Oak RdFlowers by JoanneFloristA25465 Fair Oak RdThe Old George Public HousePublic HouseA433490 Fair Oak RdFair Oak Curry HouseTake-awayA56Unit 1 Botley RdThe Barbers at Number 1BarbersA16Unit 2-3 Botley RdCoralBookmakersSG12	3-5 Campbell Way		Nail & Beauty Parlour	SG	5
441 Fair Oak RdVacantTake-awayV(A5)8443 Fair Oak RdSailfish Nautilus LimitedOfficeB18445 Fair Oak RdJoss Legal Solutions LtdSolicitorsA15449 Fair Oak RdKards and KapersCard ShopA16451 Fair Oak RdMane EventHair and Beauty SalonA16453 Fair Oak RdMane EventHair and Beauty SalonA16455 Fair Oak RdApril ScottHairdressersA14457 Fair Oak RdApril ScottHairdressersA14459 Fair Oak RdWhite and GuardEstate AgentsA24459 Fair Oak RdButcher's BlockButchersA14463 Fair Oak RdFlowers by JoanneFloristA25465 Fair Oak RdKuti's NooraniRestaurantA311492 Fair Oak RdFair Oak Curry HouseTake-awayA56Unit 1 Botley RdThe Barbers at Number 1BarbersSA16Unit 2-3 Botley RdCoralBookmakersSG12	435a Fair Oak Rd	Laura's Dog Grooming	Dog Grooming Palour	SG	3
443 Fair Oak RdSailfish Nautilus LimitedOfficeB18445 Fair Oak RdJoss Legal Solutions LtdSolicitorsA15449 Fair Oak RdKards and KapersCard ShopA16451 Fair Oak RdMane EventHair and Beauty SalonA16453 Fair Oak RdMane EventHair and Beauty SalonA16453 Fair Oak RdApril ScottHairdressersA14457 Fair Oak RdApril ScottHairdressersA14459 Fair Oak RdWhite and GuardEstate AgentsA24451 Fair Oak RdButcher's BlockButchersA14461 Fair Oak RdFlowers by JoanneFloristA25465 Fair Oak RdKuti's NooraniRestaurantA311492 Fair Oak RdFair Oak Curry HouseTake-awayA56Unit 1 Botley RdThe Barbers at Number 1BarbersA16Unit 2-3 Botley RdCoralBookmakersSG12	435b Fair Oak Rd	Fair Oak Fisheries	Take-away	A5	4
445 Fair Oak RdJoss Legal Solutions LtdSolicitorsA15449 Fair Oak RdKards and KapersCard ShopA16451 Fair Oak RdMane EventHair and Beauty SalonA16453 Fair Oak RdThe Cricketer's Public HousePublic HouseA416455 Fair Oak RdApril ScottHairdressersA14457 Fair Oak RdWhite and GuardEstate AgentsA24459 Fair Oak RdThe Pink RoomHair & BeautyA14461 Fair Oak RdButcher's BlockButchersA14463 Fair Oak RdFlowers by JoanneFloristA25465 Fair Oak RdKuti's NooraniRestaurantA311492 Fair Oak RdFair Oak Curry HouseTake-awayA56Unit 1 Botley RdThe Barbers at Number 1BarbersA16Unit 2-3 Botley RdCoralBookmakersSG12	441 Fair Oak Rd	Vacant	Take-away	V(A5)	8
449 Fair Oak RdKards and KapersCard ShopA16451 Fair Oak RdMane EventHair and Beauty SalonA16453 Fair Oak RdThe Cricketer's Public HousePublic HouseA416455 Fair Oak RdApril ScottHairdressersA14457 Fair Oak RdWhite and GuardEstate AgentsA24459 Fair Oak RdThe Pink RoomHair & BeautyA14461 Fair Oak RdButcher's BlockButchersA14463 Fair Oak RdFlowers by JoanneFloristA25465 Fair Oak RdKuti's NooraniRestaurantA311492 Fair Oak RdFair Oak Curry HouseTake-awayA56Unit 1 Botley RdThe Barbers at Number 1BarbersA16Unit 2-3 Botley RdCoralBookmakersSG12	443 Fair Oak Rd	Sailfish Nautilus Limited	Office	B1	8
451 Fair Oak RdMane EventHair and Beauty SalonA16453 Fair Oak RdThe Cricketer's Public HousePublic HouseA416455 Fair Oak RdApril ScottHairdressersA14457 Fair Oak RdWhite and GuardEstate AgentsA24459 Fair Oak RdThe Pink RoomHair & BeautyA14461 Fair Oak RdButcher's BlockButchersA14463 Fair Oak RdFlowers by JoanneFloristA25465 Fair Oak RdKuti's NooraniRestaurantA311492 Fair Oak RdFair Oak Curry HouseTake-awayA56Unit 1 Botley RdThe Barbers at Number 1BarbersA16Unit 2-3 Botley RdCoralBookmakersSG12	445 Fair Oak Rd	Joss Legal Solutions Ltd	Solicitors	A1	5
453 Fair Oak RdThe Cricketer's Public HousePublic HouseA416455 Fair Oak RdApril ScottHairdressersA14457 Fair Oak RdWhite and GuardEstate AgentsA24459 Fair Oak RdThe Pink RoomHair & BeautyA14461 Fair Oak RdButcher's BlockButchersA14463 Fair Oak RdFlowers by JoanneFloristA25465 Fair Oak RdKuti's NooraniRestaurantA311492 Fair Oak RdThe Old George Public HousePublic HouseA433490 Fair Oak RdFair Oak Curry HouseTake-awayA56Unit 1 Botley RdThe Barbers at Number 1BarbersA16Unit 2-3 Botley RdCoralBookmakersSG12	449 Fair Oak Rd	Kards and Kapers	Card Shop	A1	6
453 Fair Oak RdHousePublic HouseA416455 Fair Oak RdApril ScottHairdressersA14457 Fair Oak RdWhite and GuardEstate AgentsA24459 Fair Oak RdThe Pink RoomHair & BeautyA14461 Fair Oak RdButcher's BlockButchersA14463 Fair Oak RdFlowers by JoanneFloristA25465 Fair Oak RdKuti's NooraniRestaurantA311492 Fair Oak RdThe Old George Public HousePublic HouseA433490 Fair Oak RdFair Oak Curry HouseTake-awayA56Unit 1 Botley RdThe Barbers at Number 1BarbersA16Unit 2-3 Botley RdCoralBookmakersSG12	451 Fair Oak Rd	Mane Event	Hair and Beauty Salon	A1	6
457 Fair Oak RdWhite and GuardEstate AgentsA24459 Fair Oak RdThe Pink RoomHair & BeautyA14461 Fair Oak RdButcher's BlockButchersA14463 Fair Oak RdFlowers by JoanneFloristA25465 Fair Oak RdKuti's NooraniRestaurantA311492 Fair Oak RdThe Old George Public HousePublic HouseA433490 Fair Oak RdFair Oak Curry HouseTake-awayA56Unit 1 Botley RdThe Barbers at Number 1BarbersA16Unit 2-3 Botley RdCoralBookmakersSG12	453 Fair Oak Rd		Public House	A4	16
459 Fair Oak RdThe Pink RoomHair & BeautyA14461 Fair Oak RdButcher's BlockButchersA14463 Fair Oak RdFlowers by JoanneFloristA25465 Fair Oak RdKuti's NooraniRestaurantA311492 Fair Oak RdThe Old George Public HousePublic HouseA433490 Fair Oak RdFair Oak Curry HouseTake-awayA56Unit 1 Botley RdThe Barbers at Number 1BarbersA16Unit 2-3 Botley RdCoralBookmakersSG12	455 Fair Oak Rd	April Scott	Hairdressers	A1	4
461 Fair Oak RdButcher's BlockButchersA14463 Fair Oak RdFlowers by JoanneFloristA25465 Fair Oak RdKuti's NooraniRestaurantA311492 Fair Oak RdThe Old George Public HousePublic HouseA433490 Fair Oak RdFair Oak Curry HouseTake-awayA56Unit 1 Botley RdThe Barbers at Number 1BarbersA16Unit 2-3 Botley RdCoralBookmakersSG12	457 Fair Oak Rd	White and Guard	Estate Agents	A2	4
463 Fair Oak RdFlowers by JoanneFloristA25465 Fair Oak RdKuti's NooraniRestaurantA311492 Fair Oak RdThe Old George Public HousePublic HouseA433490 Fair Oak RdFair Oak Curry HouseTake-awayA56Unit 1 Botley RdThe Barbers at Number 1BarbersA16Unit 2-3 Botley RdCoralBookmakersSG12	459 Fair Oak Rd	The Pink Room	Hair & Beauty	A1	4
465 Fair Oak RdKuti's NooraniRestaurantA311492 Fair Oak RdThe Old George Public HousePublic HouseA433490 Fair Oak RdFair Oak Curry HouseTake-awayA56Unit 1 Botley RdThe Barbers at Number 1BarbersA16Unit 2-3 Botley RdCoralBookmakersSG12	461 Fair Oak Rd	Butcher's Block	Butchers	A1	4
492 Fair Oak RdThe Old George Public HousePublic HouseA433490 Fair Oak RdFair Oak Curry HouseTake-awayA56Unit 1 Botley RdThe Barbers at Number 1BarbersA16Unit 2-3 Botley RdCoralBookmakersSG12	463 Fair Oak Rd	Flowers by Joanne	Florist	A2	5
492 Fair Oak RdHousePublic HouseA433490 Fair Oak RdFair Oak Curry HouseTake-awayA56Unit 1 Botley RdThe Barbers at Number 1BarbersA16Unit 2-3 Botley RdCoralBookmakersSG12	465 Fair Oak Rd	Kuti's Noorani	Restaurant	A3	11
Unit 1 Botley RdThe Barbers at Number 1BarbersA16Unit 2-3 Botley RdCoralBookmakersSG12	492 Fair Oak Rd	-	Public House	A4	33
Unit 2-3 Botley Rd Coral Bookmakers SG 12	490 Fair Oak Rd	Fair Oak Curry House	Take-away	A5	6
,	Unit 1 Botley Rd	The Barbers at Number 1	Barbers	A1	6
Unit 4 Botley Rd The Oven Door Bakery A1 12	Unit 2-3 Botley Rd	Coral	Bookmakers	SG	12
	Unit 4 Botley Rd	The Oven Door	Bakery	A1	12

TOTAL	Shop Frontage Length/Use Class (m)	% of Frontage/Use Class in zone
Al	116	49%
A2	9	4%
A3	11	5%
A4	49	21%
A5	13	5%
B1	8	3%
D1	5	2%
D2		
Sui Generis	20	8%
Vacant	8	3%
GRAND TOTAL	239	100%

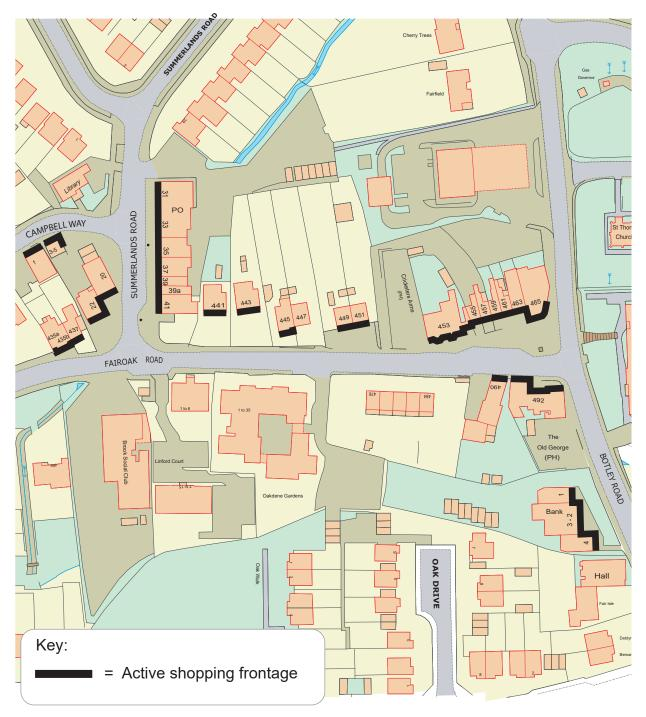
Fair Oak - Village Centre (Cont.)

Policy 139.TC of the Local Plan specifies a limit of 35% of the

frontage length on non-Class A1 uses

% non A1 retail frontage taking into account the Use Class of the vacant units	51%
% non A1 retail frontage including vacant units regardless of their Use Class	51%

Page deliberately left blank



© Crown copyright and database rights (2017) Ordnance Survey (LA100019622)

Shopping Frontage Policy Fair Oak - Village Centre



Local Centre

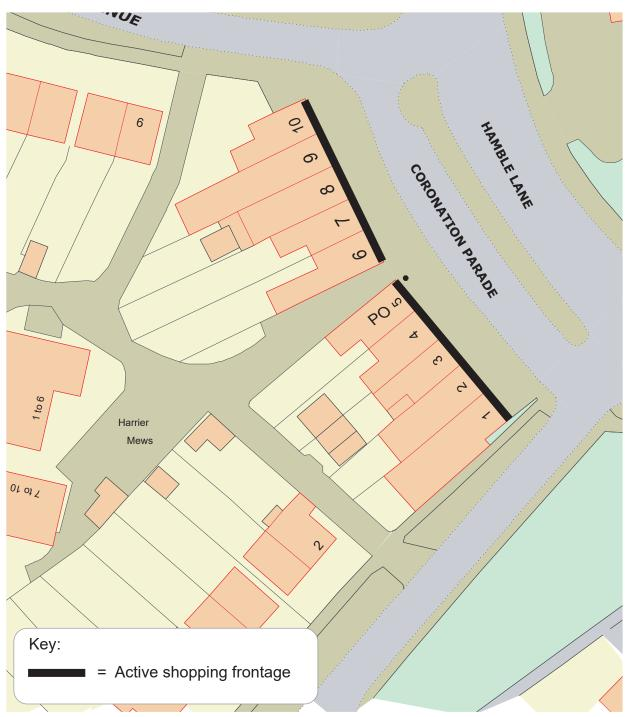
Hamble - Coronation Parade

Address	Retailer	Activity	Use Class	Shopping Frontage Length (m)
1 Coronation Parade	Best-in	Convenience Store	A1	5
2 Coronation Parade	Royal Spice Restaurant	Restaurant	A3	5
3 Coronation Parade	Ming Wah Takeaway	Take-away	A5	5
4 Coronation Parade	Kingfisher	Take-away	A5	5
5 Coronation Parade	Hamble Lane Post Office	Post Office	A1	5
6 Coronation Parade	Chambers of Hamble	Family Butchers	A1	5
7 Coronation Parade	Hamble Pharmacy	Pharmacy	A1	5
8 - 9 Coronation Parade	Со-ор	Convenience Store	A1	10
10 Coronation Parade	Emma Marston	Hairdressers	A1	5

TOTAL	Shop Frontage Length/Use Class (m)	% of Frontage/Use Class in zone
A1	35	70%
A2	-	-
A3	5	10%
A4	-	-
A5	10	20%
B1	-	-
D1	-	-
D2	-	-
Sui Generis	-	-
Vacant	-	-
GRAND TOTAL	50	100%

Policy 139.TC of the Local Plan specifies a limit of 35% of the frontage length on non-Class A1 uses

% non A1 retail frontage taking into account the Use Class of the vacant units	30%
% non A1 retail frontage including vacant units regardless of their Use Class	30%



© Crown copyright and database rights (2017) Ordnance Survey (LA100019622)

Shopping Frontage Policy Hamble - Coronation Parade



Neighbourhood Parade

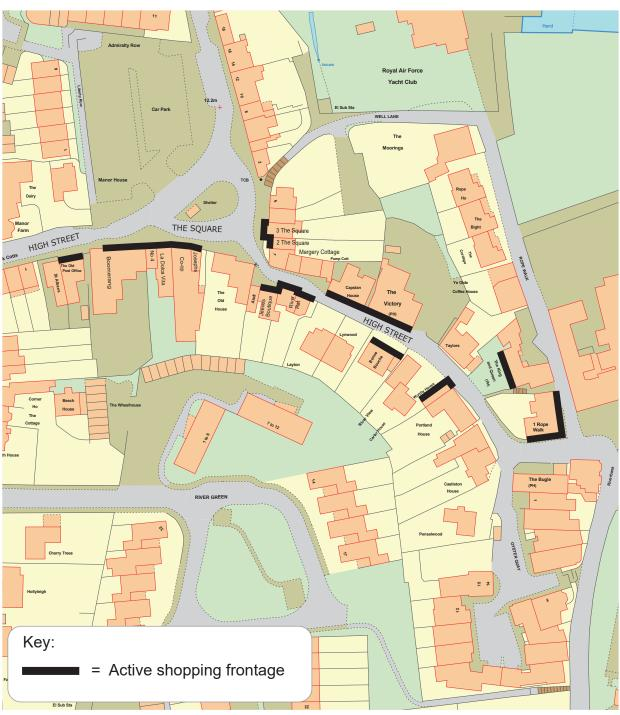
Hamble - The Square

Address	Retailer	Activity	Use Class	Shopping Frontage Length (m)
The Old Post Office, High St	Sea Sky	Art & Gift Shop	A1	8
1-2 High St/The Square	Taiger Thai Cuisine	Restaurant	A3	7.5
3 High Street/The Square	Boomerang	Restaurant	A3	7.5
4 High St/The Square	No4 Barbers Studio	Barbers	A1	4
High St/The Square	La Dolca Vita	Restaurant	A3	8
High St/The Square	CO-OP	Convenience Store	A1	6
High St/The Square	Vacant	Hairdressers	V(A1)	4
High St	Blue Bijou	Antiques & Gift Shop	A1	5
High St	River Rat	Restaurant	A3	14
High St	Jennys Café	Delicatessen/Sandwiches	A1	13
Worthy House, High St	Hamble Estate Agency	Estate Agents	A2	11
1 Rope Walk, High St	Beer Grylls	Pub/Restaurant	A4	23
High St	The King and Queen	Pub/Restaurant	A4	13
High St	The Victory	Pub/Restaurant	A4	11
Capstan House Grd Flr, High St	Ladies Fashion and Accessories	Hairdressers	A1	7
Capstan House Grd Flr, High St	Kates Boutique	Womens Clothing	A1	6
2 The Square	The Salon	Hairdressers / Beauty Salon	A1	4

TOTAL	Shop Frontage Length/Use Class (m)	% of Frontage/Use Class in zone
A1	53	34%
A2	11	7%
A3	37	24%
A4	47	30%
A5		
B1		
D1		
D2		
Sui Generis		
Vacant	9	6%
GRAND TOTAL	157	100%

Policy 139.TC of the Local Plan specifies a limit of 35% of the frontage length on non-Class A1 uses

% non A1 retail frontage taking into account the Use Class of the vacant units	61%
% non A1 retail frontage including vacant units regardless of their Use Class	66%



© Crown copyright and database rights (2016) Ordnance Survey (LA100019622)

Shopping Frontage Policy Hamble - The Square



Local Centre

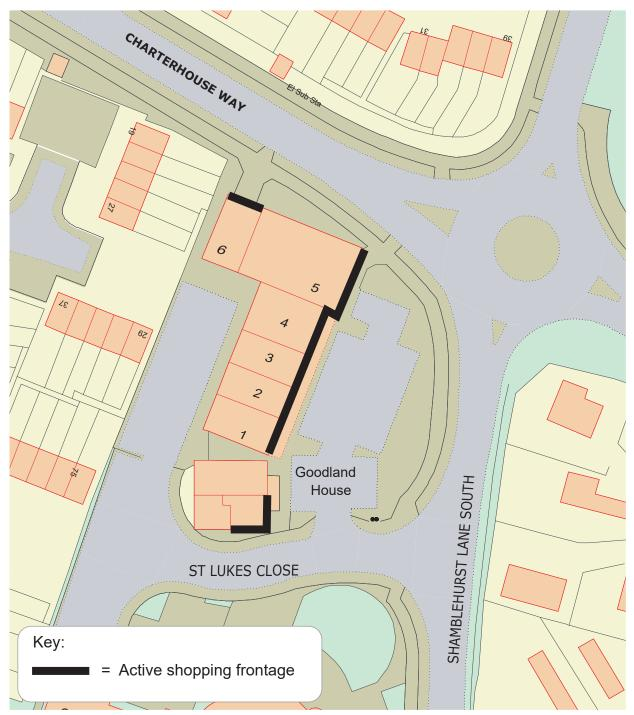
Hedge End - St Luke's Close / Shamblehurst Lane

Address	Retailer	Activity	Use Class	Shopping Frontage Length (m)
Unit 1	Monsoon	Restaurant/ Take-away	A3	5
Unit 2	La'Ora	Hairdresser	A1	5
Unit 3	Animed Vetinary Clinic	Vet	D1	5
Unit 4-5	Tesco	Convenience Store	A1	24
Unit 6	Dovecote Dental Health Care	Dentist	D1	5
Goodland House	St Luke's Pharmacy	Pharmacy	A1	12

TOTAL	Shop Frontage Length/Use Class (m)	% of Frontage/Use Class in zone	
Al	41	73%	
A2			
A3	5	9%	
A4			
A5			
B1			
D1	10	18%	
D2			
Sui Generis			
Vacant			
GRAND TOTAL	56	100%	

Policy 139.TC of the Local Plan specifies a limit of 35% of the frontage length on non-Class A1 uses

% non A1 retail frontage taking into account the Use Class of the vacant units	27%
% non A1 retail frontage including vacant units regardless of their Use Class	27%



© Crown copyright and database rights (2017) Ordnance Survey (LA100019622)

Shopping Regeneration Policy Hedge End - St Luke's Close / Shamblehust Lane



Neighbourhood Parade

Hedge End - Village Centre - Primary Shopping Frontage

Address	Retailer	Activity	Use Class	Shopping Frontage Length (m)
1 St John's Centre	Peter A Bryant	Dry Cleaners	A1	6
2 St John's Centre	Nationwide	Building Society	A2	6
3-4 St John's Centre	Coral	Bookmakers	SG	12
5a St John's Centre	H J Everett	Chemist	A1	8
5 St John's Centre	Sirs Only	Hairdresser	A1	8
6 St John's Centre	Domino's	Take-away	A5	9
Post Office Chamber, St John's Centre	Hedge Post Office	Post Office	A1	15
Lloyds Bank Chamber, St John's Centre	Lloyds TSB	Bank	A2	23
1 Lower Northam Rd	Barclays	Bank	A2	21
1a Lower Northam Rd	David Fogg	Chemist	A1	5
1b Lower Northam Rd	Wok Hard	Takeaway	A5	5
1c Lower Northam Rd	Peter Shergold	Hairdresser	A1	5
1d Lower Northam Rd	Fruit, Veg and Flowers	Florist & Veg Shop	A1	5
3 Lower Northam Rd	National Westminster	Bank	A2	12
3a Lower Northam Rd	Greggs	Bakery	A1	5
5 Lower Northam Rd	Vacant	Card shop	V(A1)	5
5a Lower Northam Rd	Hedge End Kebab and Pizza	Takeaway	V(A5)	5
7 Lower Northam Rd	Vacant	Travel Agents	V(A1)	5
7a Lower Northam Rd	The Co-operative Funeral Care	Funeral Directors	A1	5
9 Lower Northam Rd	Revitalise	Charity Shop	A1	5
9a Lower Northam Rd	Purbani Tandoori	Restaurant	A3	5
9b Lower Northam Rd	HSL Back Chairs	Furniture Store	A1	13
11 Lower Northam Rd	Browns Hair	Hairdressers	A1	13
11a Lower Northam Rd	Marie Curie	Charity Shop	A1	7
13 Lower Northam Rd	Cotswold	Outdoor Clothing	A1	19
1 Upper Northam Rd	Vacant	Vacant	V(A1)	22
3 Upper Northam Rd	Betfred	Bookmakers	SG	8
3a Upper Northam Rd	Printline	Printing	A1	3
5 Upper Northam Rd	J Henry's Fish & Chips	Take-away	A5	5
5a Upper Northam Rd	The Flower Garden	Florist	A1	4
7 Upper Northam Rd	Wilton Carpets	Carpets	A1	7
7a Upper Northam Rd	Costa Coffee	Café	A3	7

70 Town Centres, Local Centres & Shopping Parades - Details of Occupancy

Hedge End - Village Centre - Primary Shopping Frontage

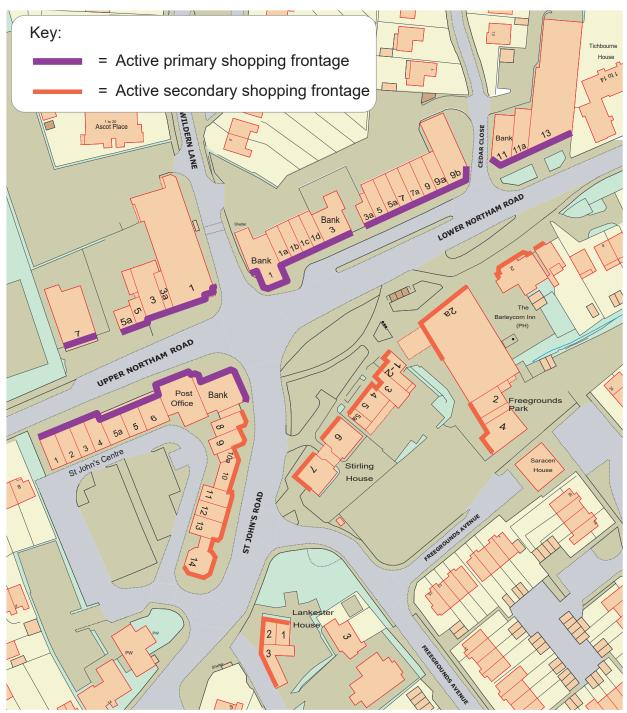
	<u> </u>				<u> </u>
Address	Floorspace Net (ft²)	Floorspace Net (m²)	Floorspace Gross (ft ²)	Floorspace Gross (m ²)	VOA Ref no.
	704	65	804	75	701783802149
	727	68	776	72	701775352138
	1,673	155	1,673	155	701775351858
	842	78	842	78	701775351860
	722	67	806	75	701775351859
	691	64	954	89	701775350060
	1,969	183	2,776	258	701775351835
	1,586	147	2,498	232	701775351868
	1,181	110	1,993	185	701749151317
	545	51	828	77	701749151218
	562	52	840	78	701749151219
	562	52	833	77	701749152444
	570	53	851	79	701749151221
	983	91	2,013	187	701749151222
	443	41	880	82	701749151223
	693	64	984	91	701749151224
	567	53	976	91	701749151225
	636	59	921	86	701749151226
	750	70	1,040	97	701749151227
	719	67	1,009	94	701749151228
	804	75	1,103	103	701749151229
	2,460	229	3,571	332	701749152413
	1,321	123	2,463	229	701749151231
	972	90	972	90	701749151232
	10,280	955	11,861	1,102	701749151233
	9,414	875	13,843	1,286	701783802139
	1,073	100	1,435	133	701783802142
	377	35	446	41	701783802143
	441	41	944	88	701783802144
	396	37	396	37	701783802145
	1,346	125	1,346	125	7017838000071
	1,355	126	1,968	183	7017838000072

Hedge End - Village Centre - Primary Shopping Frontage (Cont.)

TOTAL	Shop Frontage Length/ Use Class (m)	% of Frontage/Use Class in zone
A1	133	47%
A2	62	22%
A3	12	4%
A4		
A5	19	7%
B1		
D1		
D2		
Sui Generis	20	7%
Vacant	37	13%
GRAND TOTAL	283	100%

Policy 137.TC of the Local Plan specifies a limit of 20% of the frontage length on non-Class A1 uses

% non A1 retail frontage taking into account the Use Class of the vacant units	42%
% non A1 retail frontage including vacant units regardless of their Use Class	53%



© Crown copyright and database rights (2017) Ordnance Survey (LA100019622)

Shopping Frontage Policy Hedge End Village Centre



District Centre

Hedge End - Village Centre - Secondary Zone

Address	Retailer	Activity	Use Class	Shopping Frontage Length (m)
Unit 8 St John's Centre	Solent Locksmiths Limited	Locksmiths	A1	7
Unit 9 St John's Centre	Prime Time	Video Rentals & Vape Shop	A1	10
Unit 10a St John's Centre	Nail Bar	Nail Bar	SG	3
Unit 10 St John's Centre	Rawlings	Opticians	A1	10
Unit 11 St John's Centre	Mr Pizza	Take-away	A5	7
Unit 12 St John's Centre	Beal Letting Agents	Letting Agents	A2	6
Unit 13 St John's Centre	White & Guard	Estate Agents	A2	7
Unit 14 St John's Centre	Hays Travel	Travel Agents	A1	16
Unit 1 Lankester House	Richmonds	Estate Agents	A2	5
Unit 2 Lankester House	Leaders	Letting Agents	A2	14
Unit 3 Lankester House	Kettle & Cake	Café	A3	18
1-2 St John's Rd	E Liquid Ciggy Juice	Vape Shop	A1	16
3 St John's Rd	Driver Belcher Solicitors	Solicitors	A2	6
4 St John's Rd	Fox & Sons	Estate Agents	A2	11
5 St John's Rd	Eric Robinson Solicitors	Solicitors	A2	4
5a St John's Rd	Cry Charity Shop	Charity Shop	A1	6
6 St John's Rd	Cry Charity Shop at Home	Charity Shop	A1	8
7 St John's Rd	Hedge End Domestics	White Goods Shop	A1	19
2a Freegrounds Park	Со-ор	Supermarket	A1	30
2 Freegrounds Park	Countess Mountbatten Charity Boutique	Charity Shop	A1	7
4 Freegrounds Park	Cake & Sugarcraft Centre	Cake Shop	A1	15
2 Lower Northam Rd	The Barleycorn	Pub	A4	15
4 Lower Northam Rd	Hong Kong Garden	Take-away	A5	5

TOTAL	Shop Frontage Length/ Use Class (m)	% of Frontage/Use Class in zone
A1	144	59%
A2	53	22%
A3	18	7%
A4	15	6%
A5	12	5%
B1		
D1		
D2		
Sui Generis	3	1%
Vacant		
GRAND TOTAL	245	100%

Hedge End - Village Centre - Secondary Zone (Cont.)

Policy 138.TC of the Local Plan permits the change to A2, A3 or club, leisure or cultural uses. A proposal for an A5 use should also comply with policy 142.TC

····· · ···· · · · · · · · · · · · · ·	
% non A1 retail frontage taking into account the Use Class of the vacant units	41%
% non A1 retail frontage including vacant units regardless of their Use Class	41%

Netley - Station Road

Address	Retailer	Activity	Use Class	Shopping Frontage Length (m)
18-22 Station Rd	Со-ор	Convenience Store	A1	28
30 Station Rd	Esoteric Estates	Estate Agents	A2	6
32-34 Station Rd	Netley Abbey PO	Post Office	A1	11
36 Station Rd	Netley Nibbles	Café	A3	6

TOTAL	Shop Frontage Length/Use Class (m)	% of Frontage/Use Class in zone
Al	39	76%
A2	6	12%
A3	6	12%
A4		
A5		
B1		
D1		
D2		
Sui Generis		
Vacant		
GRAND TOTAL	51	100%

Policy 139.TC of the Local Plan specifies a limit of 35% of the frontage length on non-Class A1 uses

% non A1 retail frontage taking into account the Use Class of the vacant units	24%
% non A1 retail frontage including vacant units regardless of their Use Class	24%



© Crown copyright and database rights (2017) Ordnance Survey (LA100019622)

Shopping Frontage Policy Netley - Station Road



Local Centre

Netley - Victoria Road

Address	Retailer	Activity	Use Class	Shopping Frontage Length (m)
16 Victoria Rd	Purbani	Indian and Bangladeshi Restaurant	A3	11
17 Victoria Rd	Hunters Estate Agents	Estate Agents	A2	5
19A Victoria Road	Hair Created by Jo	Gents Hairdresser	A1	5
19B Victoria Road	Lucia's Second to none hair studio	Ladies Hairdresser	A1	6
26 Victoria Rd	Bespoke	Hairdressers	A1	3
31 Victoria Rd	Hin Wong Chinese Takeaway	Take-away	A5	6
32 Victoria Rd	Abbey Cleaners	Dry Cleaners	A1	5
33-34 Victoria Rd	Vacant	Convenience Store	V(A1)	10
35 Victoria Rd	Jolly Friar	Take-away	A5	5
36 Victoria Rd	Netley Garage	Garage	SG	6
37 Victoria Rd	Netley Tax Shop	Office	A2	3
38 Victoria Rd	Bakers Dozen	Bakery	A1	4
38a Victoria Rd	Netley Tandoori	Take-away	A5	4
39 Victoria Rd	Netley Victoria Club	Club	D2	11
40-41 Victoria Rd	Vacant	Chemist	V(A1)	9

TOTAL	Shop Frontage Length/Use Class (m)	% of Frontage/Use Class in zone
A1	23	25%
A2	8	9%
A3	11	12%
A4		
A5	15	16%
B1		
D1		
D2	11	12%
Sui Generis	6	6%
Vacant	19	20%
GRAND TOTAL	93	100%

Policy 139.TC of the Local Plan specifies a limit of 35% of the frontage length on non-Class A1 uses

% non A1 retail frontage taking into account the Use Class of the vacant units	55%
% non A1 retail frontage including vacant units regardless of their Use Class	75%



© Crown copyright and database rights (2017) Ordnance Survey (LA100019622)

Shopping Frontage Policy Netley - Victoria Road



Local Centre

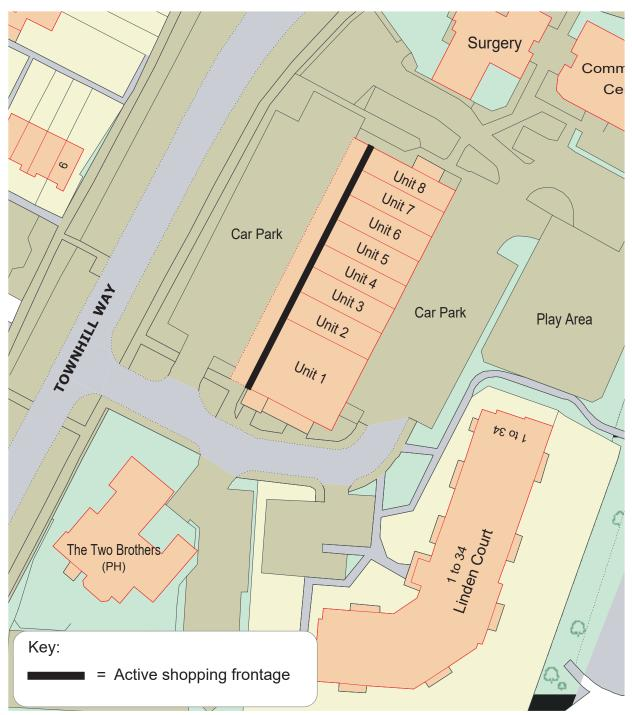
West End - Townhill Centre

Address	Retailer	Activity	Use Class	Shopping Frontage Length (m)
Unit 1	Tesco Express	Convenience Store	A1	15
Unit 2 and 3	Jewels	Indian Restaurant	A3	10
Unit 4	Lloyds Pharmacy	Pharmacy	A1	5
Unit 5	E'Clips	Hairdressers	A1	5
Unit 6	Barnardo's	Charity Shop	A1	5
Unit 7	Hong Kong Chef	Take-away	A5	5
Unit 8	Chip Stop	Take-away	A5	6

TOTAL	Shop Frontage Length/Use Class (m)	% of Frontage/Use Class in zone
A1	30	59%
A2	-	-
A3	10	20%
A4	-	-
A5	11	22%
B1	-	-
D1	-	-
D2	-	-
Sui Generis	-	-
Vacant	-	-
GRAND TOTAL	51	100%

Policy 139.TC of the Local Plan specifies a limit of 35% of the frontage length on non-Class A1 uses

% non A1 retail frontage taking into account the Use Class of the vacant units	41%
% non A1 retail frontage including vacant units regardless of their Use Class	41%



© Crown copyright and database rights (2017) Ordnance Survey (LA100019622)

Shopping Frontage Policy West End - Townhill Centre



Neighbourhood Parade

West End - Village Centre

Address	Retailer	Activity	Use Class	Shopping Frontage Length (m)
2a Lower New Rd	Bet Fred	Bookmakers	SG	7
30 High St	Southampton Trophies & Engraving	Trophy & Engraving Shop	A1	6
34 High St	New Chapel Garage	Garage	SG	9
38 High St	Dental Health Practice	Dentists	D1	9
39 High St	Revitalise	Charity Shop	A1	18
43-45 High St	In-Excess	Hardware Store	A1	28
44 High St	Clarke Mews	Estate Agents	A2	11
46 High St	Mountbatten	Charity shop	A1	5
48a High Street	Ukulele Heaven	Music Shop	A1	3
48b High St	Beales Gents Hairdressing	Hairdressers	A1	7
47-51 High St	ASDA	Supermarket	A1	28
50 High St	Residential	Changed to Residential	Res	-
52 High St	Peony	Take-away	A5	5
52a High St	West End Tandoori	Take-away	A5	5
54 High St	West One	Hair & Beauty	A1	5
54a High St	Kebab & Pizza Place	Take-away	A5	6
56 High St	Carpet News	Carpet Shop	A1	18
59 High St	West End Brewery	Pub / Restaurant	A4	18
61 High St	West End Post Office	Post Office	A1	19
63 High St	Visions Maintenance Services Ltd	Window & Door Maintenance	A2	4
65 High St	The Rainbow Centre	Charity Shop	A1	6
67-71 High St	Kia Motors	Car Sales & Garage	SG	32
73-75 High St	Londis	Convenience Store	A1	11
77 High St	Everetts Pharmacy	Dispensing Chemist	A1	5
79 High St	Bakers Dozen	Bakery	A1	5
81 High St	Snippits	Hairdressers	A1	5
83 High St	Best Fry	Take-away	A5	5
85 High St	Pure Property Group	Estate Agents	A2	9
87 High St	NIM Nails and Beauty	Beauty Salon	SG	6

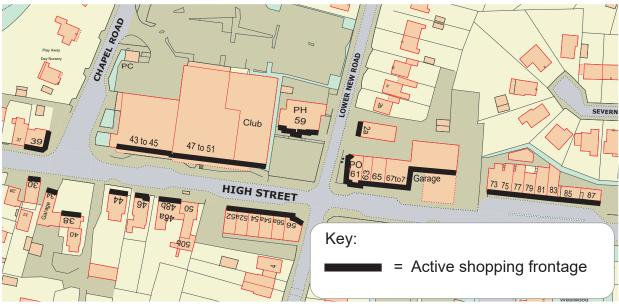
TOTAL	Shop Frontage Length/Use Class (m)	% of Frontage/Use Class in zone
Al	169	57%
A2	24	8%
A3		
A4	18	6%
A5	21	7%
B1		
D1	9	3%
D2		
Sui Generis	54	18%
Vacant		
GRAND TOTAL	295	100%

West End - Village Centre (Cont.)

Policy 139.TC of the Local Plan specifies a limit of 35% of the frontage length on non-Class A1 uses

% non A1 retail frontage taking into account the Use Class of the vacant units	43%
% non A1 retail frontage including vacant units regardless of their Use Class	43%

Percentage figures subject to rounding



© Crown copyright and database rights (2017) Ordnance Survey (LA100019622)

Shopping Frontage Policy West End - Village Centre



Local Centre

End of document

Eastleigh Borough Council Eastleigh House Upper Market Street Eastleigh Hampshire SO50 9YN

Tel: 023 8068 8000 Email: LocalPlan@eastleigh.gov.uk Web: www.eastleigh.gov.uk

The information can be provided in alternative formats including large print, audiotape, Braille and some other languages by calling 023 8068 8000, emailing <u>localplan@eastleigh.gov.uk</u> or texting 07797 87001